

Local Plan

MC1: Annex 1 Proposed Main Modification Policies Map Changes





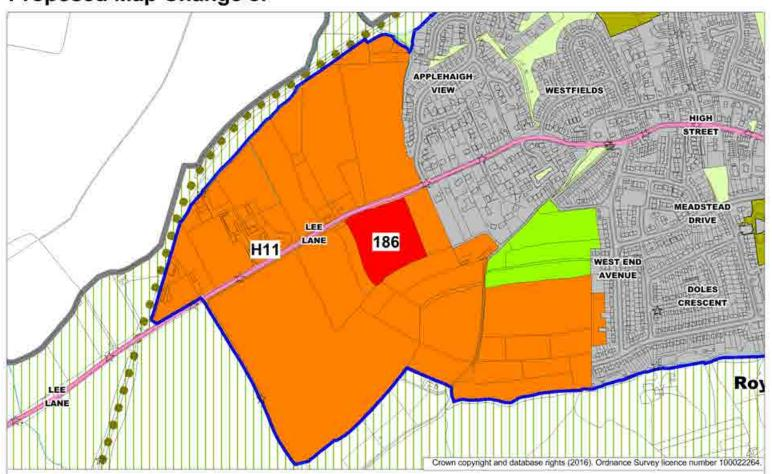
Proposed Changes to Submission Policies Map

The table below contains a list of the changes required to the Policies Map arising from proposed Main Modifications.

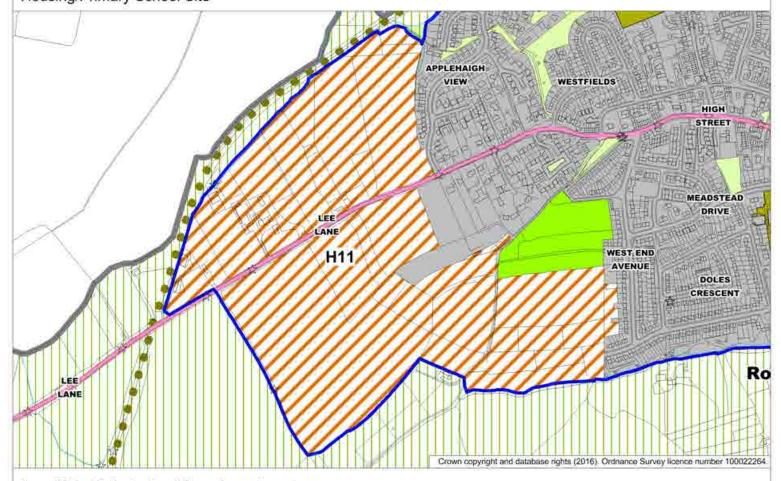
Map change reference	Map Change	Reason for change	Main Modification Reference number
Map change 5 – Map 9	Merged housing site H11 and Primary School site 186 and change allocation to Mixed Use	To reflect change to mixed use site	MAIN 66
Map change 22 – New inset map 7	New inset map to show extent of area with Petroleum Exploration and Development Licence Areas (PEDL)	Updated information	MAIN 122
Map change 23	Site H73 change from Housing allocation and undevelopable land due to heritage notation. Revert to Green Belt with the exception of the north western corner which is to be retained as a housing allocation.	Updated information	MAIN 41
Map change 24	Site H77 expansion of hatched historic area notation	Updated information	MAIN 59
Map change 25	Delete housing allocation site H2 from policies map	Updated information	MAIN 54
Map change 26	Site H79 . Proposed change from Safeguarded Land to housing allocation to account for loss of allocation site H2. Site included in Examination Consultation.	Updated information	MAIN 60
Map change 29	Site N1 Wentworth Industrial Park, Tankersley. Change from Green Space to employment land allocation	Updated information	MAIN 26
Map change 30	Merge sites AC12 and H44 into one allocation	Updated information	MAIN 84
Map change 31	Deletion of allocation site H72.	Updated information	MAIN 40
Map change 32	Part of employment allocation HOY5 brought into housing allocation H16	Updated information	MAIN 25 MAIN 57
Map change 35	Site 460 Land off Mount Vernon Road, Worsbrough, Barnsley Proposed additional housing site in Examination Consultation	Updated information	MAIN 42
Map change 37	Site EC3 land north of Shafton. Proposed additional housing site in Examination Consultation. Merged with housing allocation H22.	Updated information	MAIN 43
Map change 37	Site EC4 land north of Shafton. Proposed additional Safeguarded Land site in	Updated information	MAIN 112

	Examination Consultation.		
Map change 38	Site EC5 Land between Stead Lane and Sheffield Road, Hoyland Common. Proposed additional housing site in Examination Consultation.	Updated information	MAIN 62
Map change 40	Site EC8 Land off Roughbirchworth Lane, Oxspring. Proposed additional housing site in Examination Consultation.	Updated information	MAIN 68
Map change 43	Site EC10 Land off High Street, Great Houghton. Proposed additional housing site in Examination Consultation.	Updated information	MAIN 69
Map change 45	Site EC12 Land off Cote Lane, Thurgoland. Proposed additional housing site in Examination Consultation.	Updated information	MAIN 70
Map change 46	Site 476 Land off New Road, Tankersley. Proposed additional housing site in Examination Consultation.	Updated information	MAIN 72
Map change 47	Site EC13 Everill Gate Farm, Broomhill. Proposed additional housing site in Examination Consultation.	Updated information	MAIN 73
Map change 48	Site 957 Land at Hall Farm Church Street, Barnsley. Proposed additional housing site in Examination Consultation.	Updated information	MAIN 74
Map change 49	Site SAF22 north of Halifax Road, Thurgoland. Proposed additional housing site in Examination Consultation.	Updated information	MAIN 71
Map change 50	HOY 1 Change from employment land to employment land and part greenspace.	Updated information	MAIN 21
Map change 57	Site UB16 Bleachcroft Way. Change from employment allocation to housing.	Updated information	MAIN 34
Map change 59	Site RSV1 site deleted. Area to be shown as Green Belt	Updated information	MAIN 30
Policies Map Inset Map 6	Delete Inset map 6 – Wind Turbine Areas of Search	Removal of policy REAC1 and associated inset map	MAIN 121

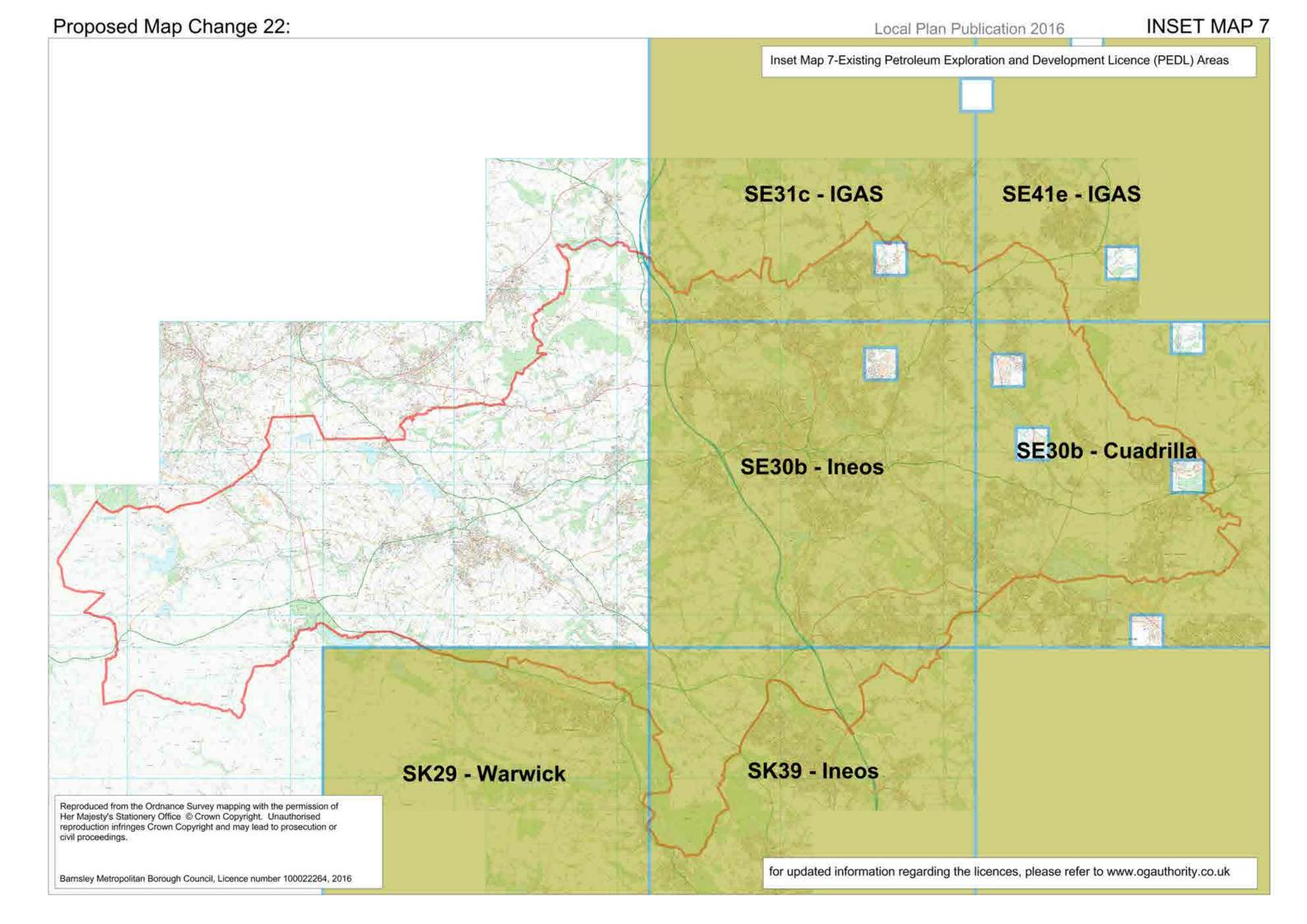
Proposed Map Change 5:



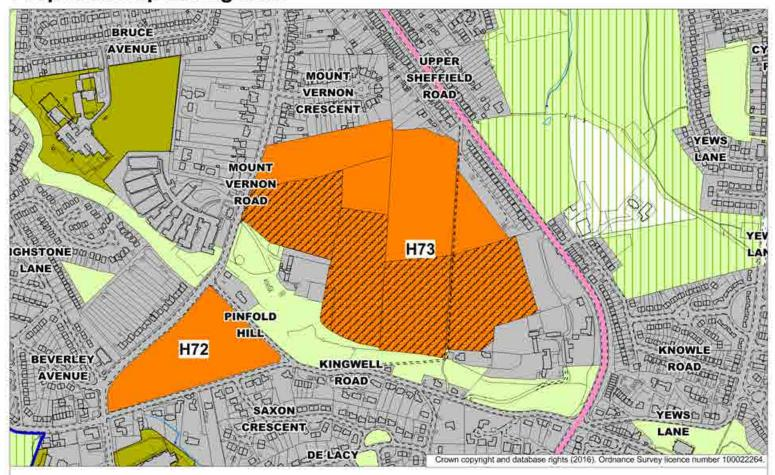
Local Plan Publication Consultation: Land at Lee Lane, Royston Housing/Primary School Site



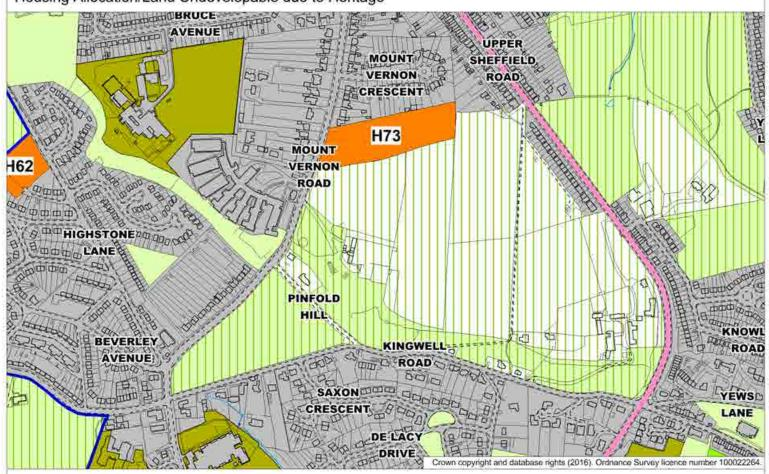
Local Plan Submission Minor Amendment: Land at Lee Lane, Royston Allocation change from Housing and Primary School site, to Mixed Use and Housing



Proposed Map Change 23:

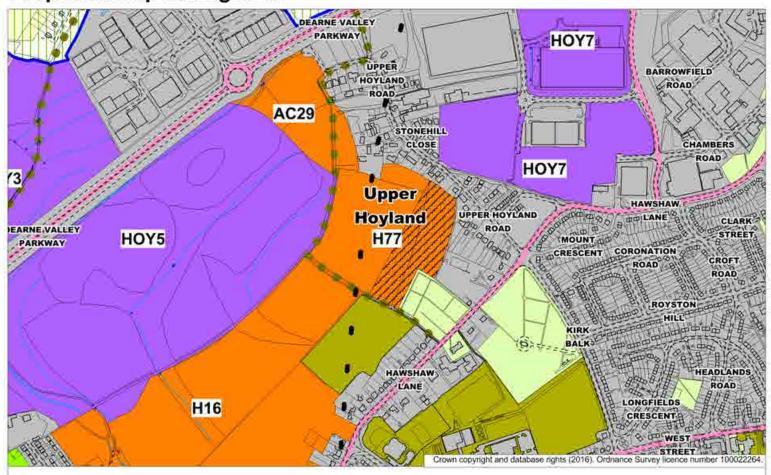


Local Plan Publication Consultation: Land Mount Vernon Road, Worsbrough Housing Allocation/Land Undevelopable due to Heritage

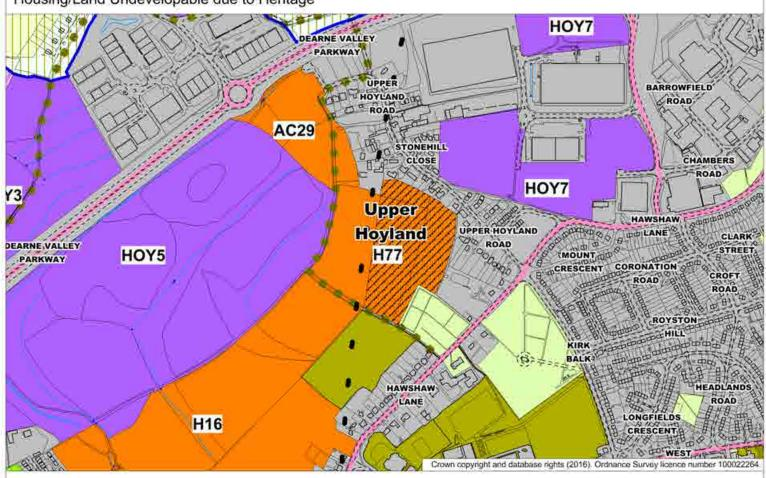


Local Plan Submission Minor Amendment: Land North of Kingwell Road, Worsbrough Housing/Green Belt

Proposed Map Change 24:

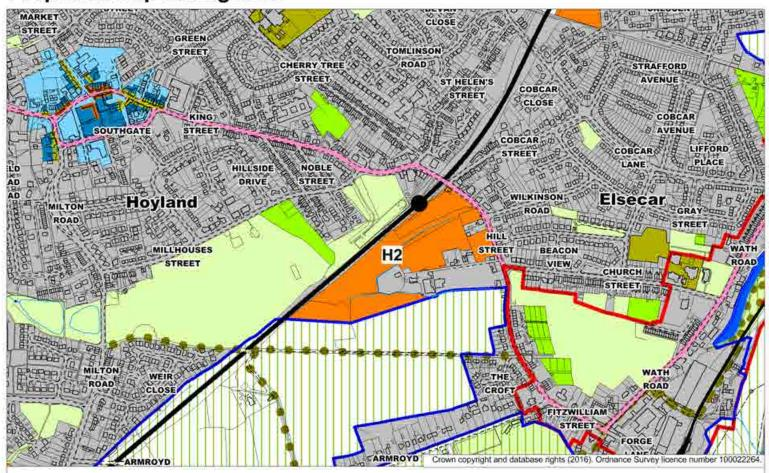


Local Plan Publication Consultation: Land West of Upper Hoyland Road Housing/Land Undevelopable due to Heritage

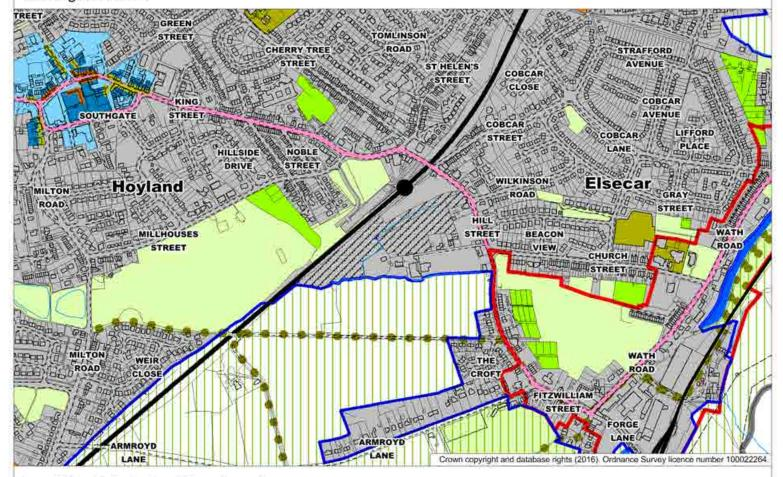


Local Plan Submission Minor Amendment: Land West of Upper Hoyland Road Extension of the Area Undevelopable due to Heritage as agreed with English Heritage

Proposed Map Change 25:

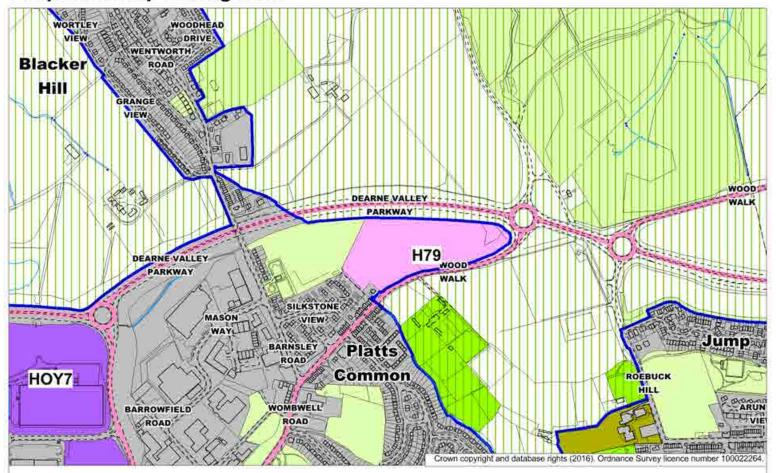


Local Plan Publication Consultation: Land off Hill Street, Elsecar Housing Allocation

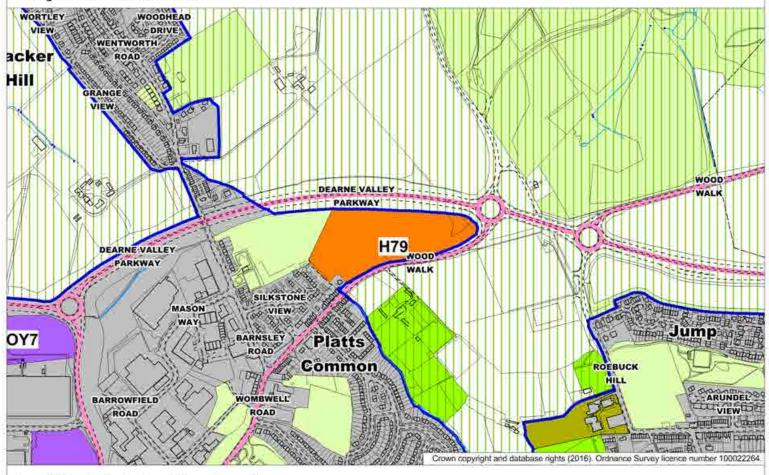


Local Plan Submission Minor Amendment: Land off Hill Street, Elsecar Urban Fabric/Area Undevelopable due to Heritage

Proposed Map Change 26:

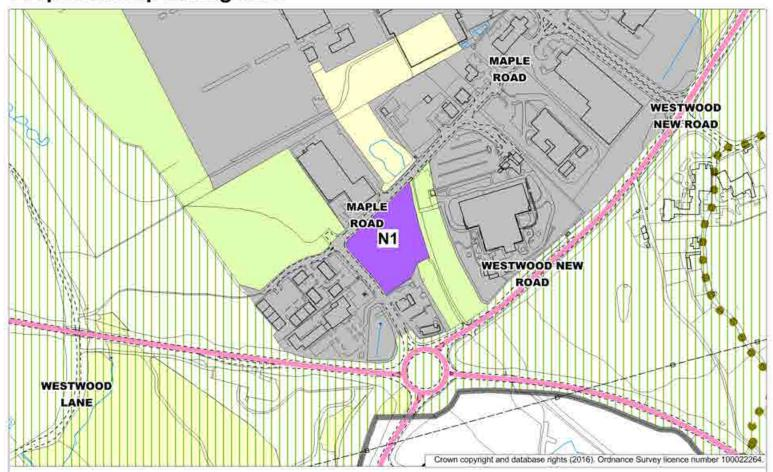


Local Plan Publication Consultation: Land south of Dearne Valley Parkway, Platts Common Safeguarded Land Allocation



Local Plan Submission Minor Amendment: Land south of Dearne Valley Parkway, Platts Common Housing Allocation

Proposed Map Change 29:

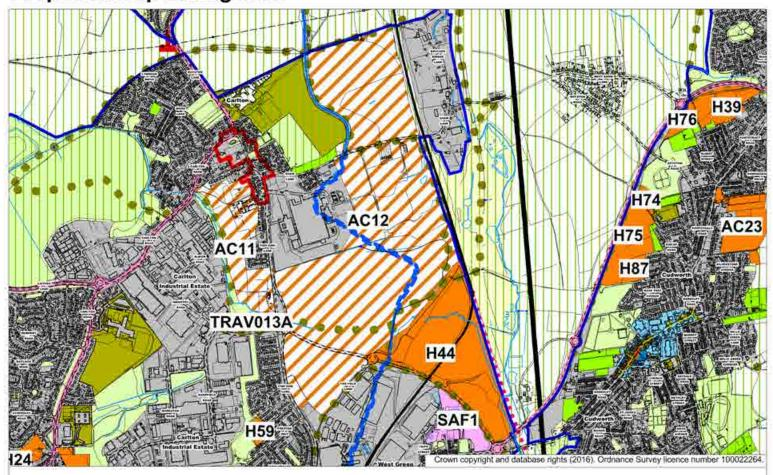


Local Plan Publication Consultation: Wentworth Industrial Estate, Tankersley Greenspace

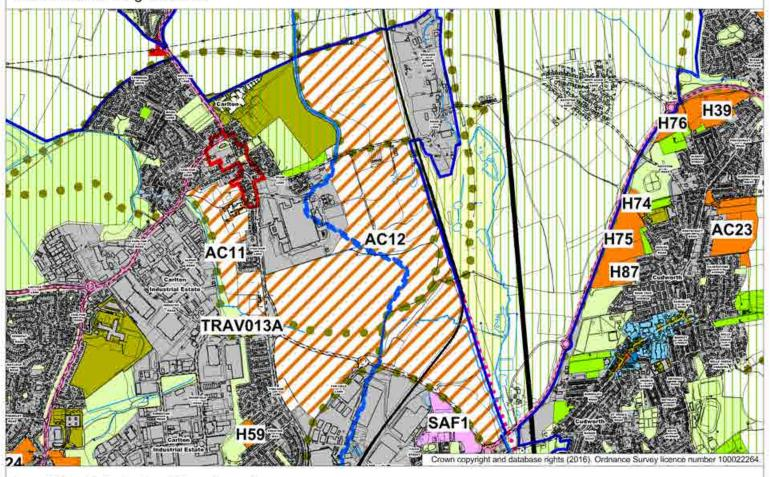


Local Plan Submission Minor Amendment: Wentworth Industrial Estate, Tankersley Employment Land Allocation

Proposed Map Change 30:

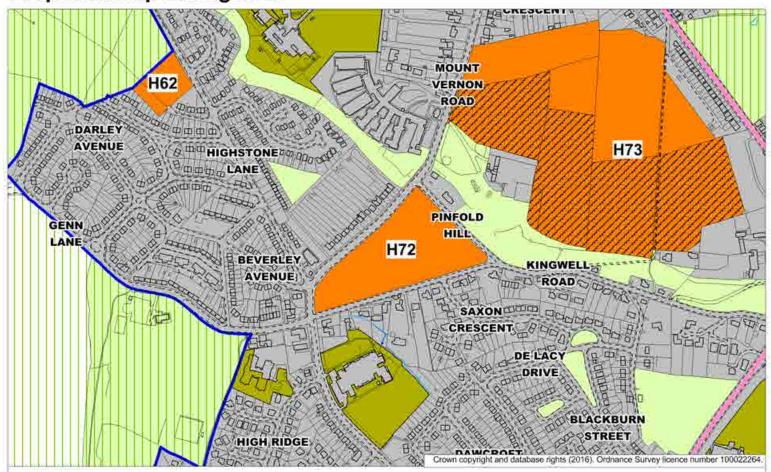


Local Plan Publication Consultation: Land between Shaw Lane & West Green Link Road Mixed Use/Housing Allocation

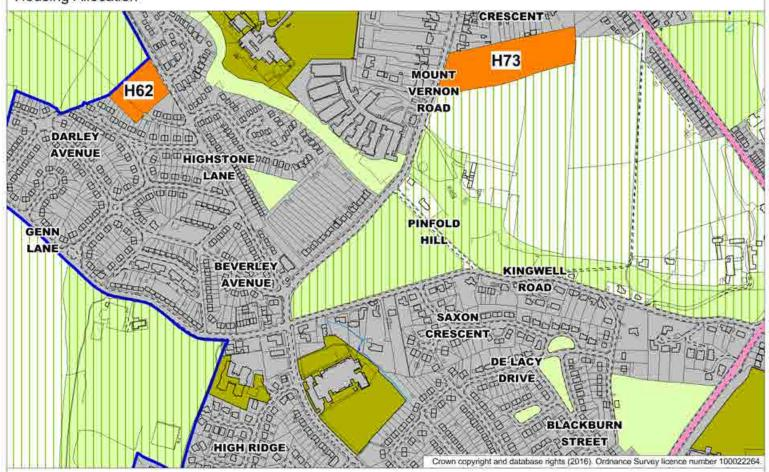


Local Plan Submission Minor Amendment: Land between Shaw Lane & West Green Link Road Merged sites to Mixed Use allocation

Proposed Map Change 31:

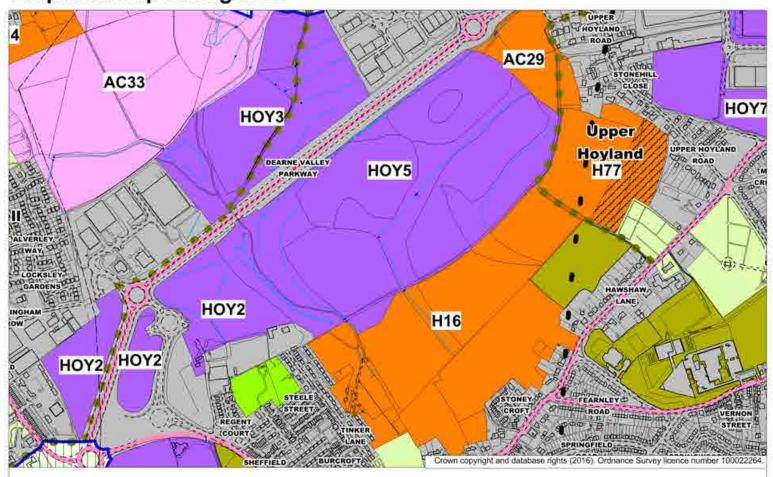


Local Plan Publication Consultation: Land North of Kingwell Road, Worsbrough Housing Allocation

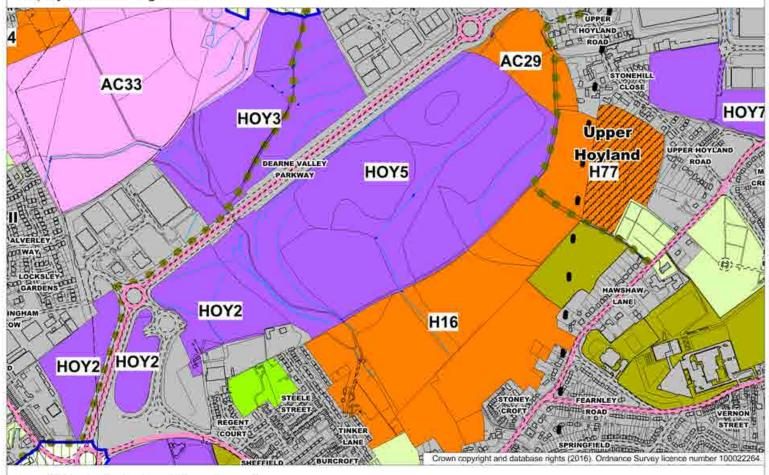


Local Plan Submission Minor Amendment: Land North of Kingwell Road, Worsbrough Green Belt/Greenspace

Proposed Map Change 32:

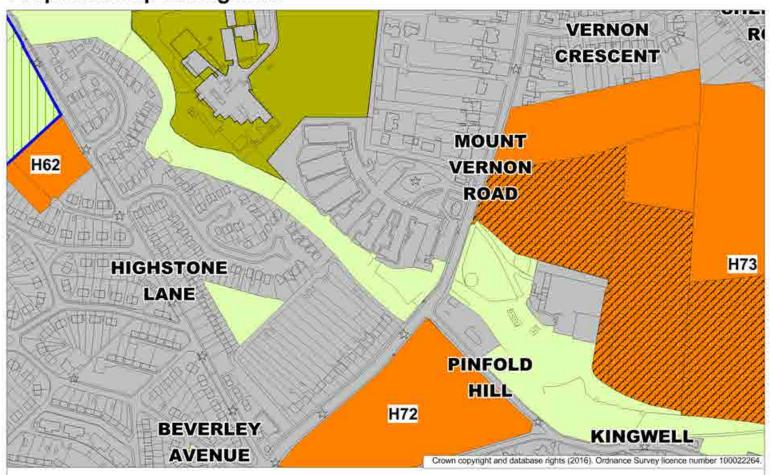


Local Plan Publication Consultation: HOY5/H16 Land South of Dearne Valley Parkway Employment/Housing Allocation

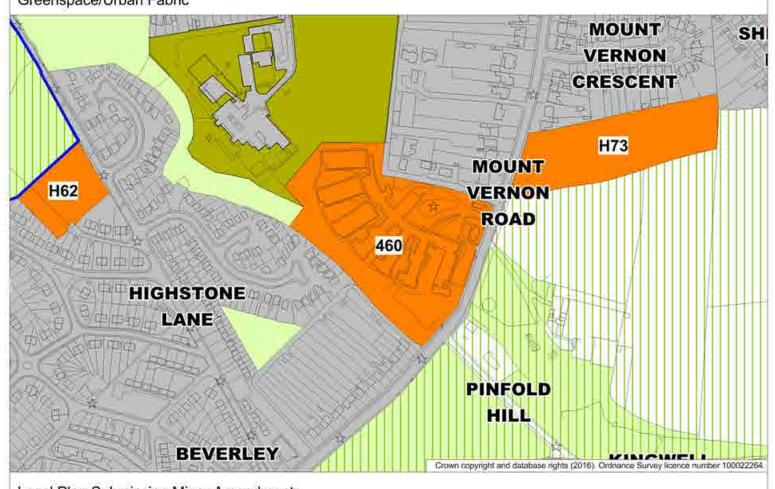


Local Plan Submission Minor Amendment: HOY5/H16 Land South of Dearne Valley Parkway Employment/Housing Allocation minor map change

Proposed Map Change 35:

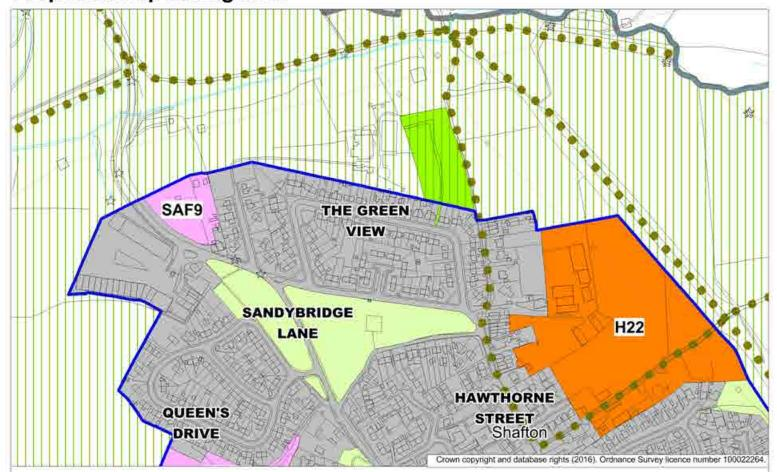


Local Plan Publication Consultation: Land off Mount Vernon Road, Barnsley Greenspace/Urban Fabric

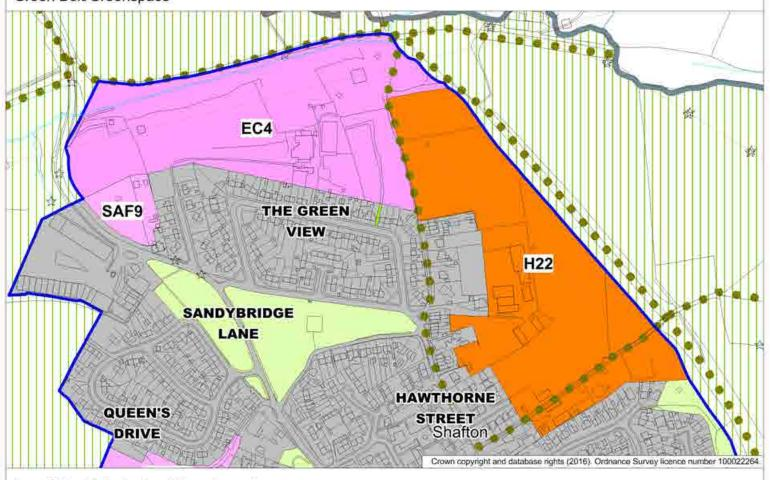


Local Plan Submission Minor Amendment: 460 - Land off Mount Vernon Road, Barnsley Housing Allocation

Proposed Map Change 37:

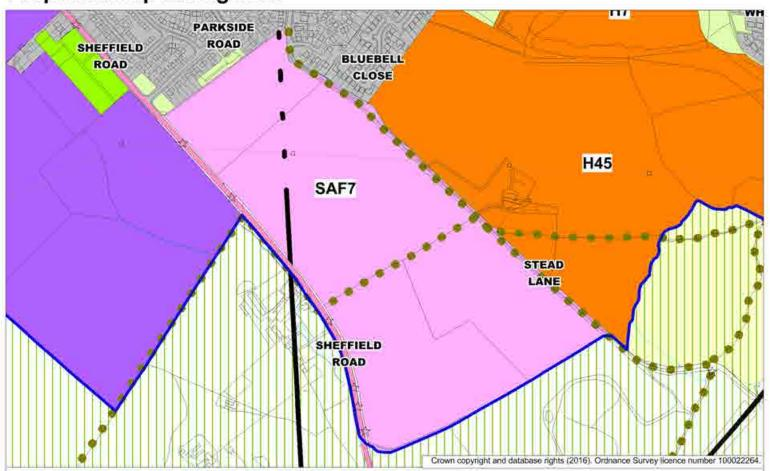


Local Plan Publication Consultation: Land East of Sandybridge Lane, Shafton Green Belt/Greenspace

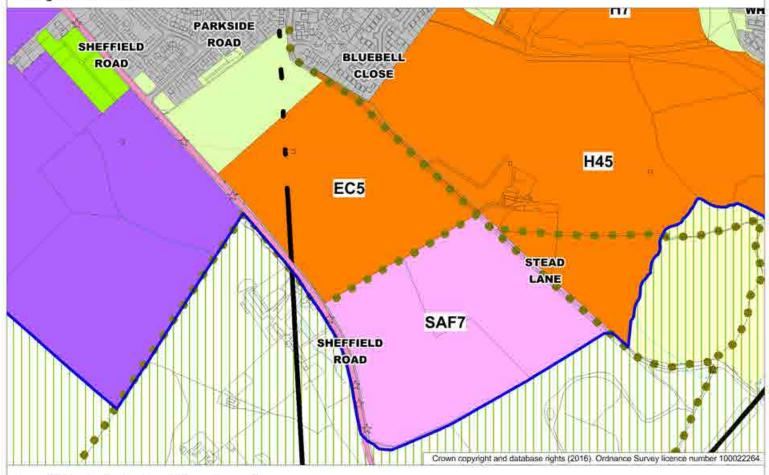


Local Plan Submission Minor Amendment: Land East of Sandybridge Lane, Shafton Housing, Safeguarded Land and resulting change to Settlement Boundary

Proposed Map Change 38:

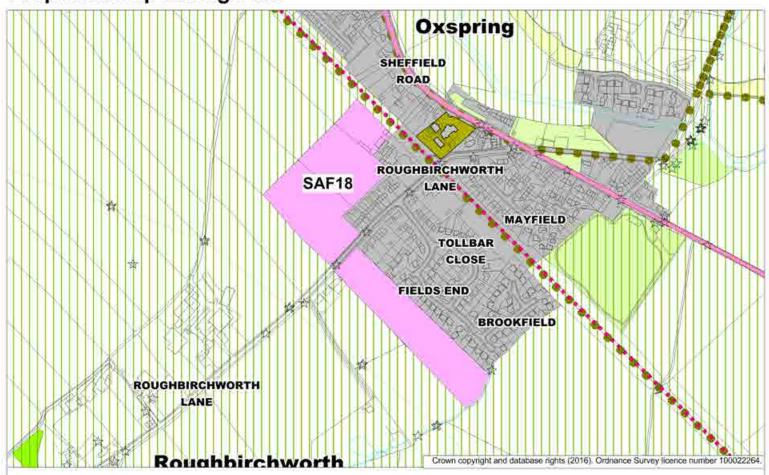


Local Plan Publication Consultation: Site SAF7 Land between Stead Land and Sheffield Road, Hoyland Common Safeguarded Land

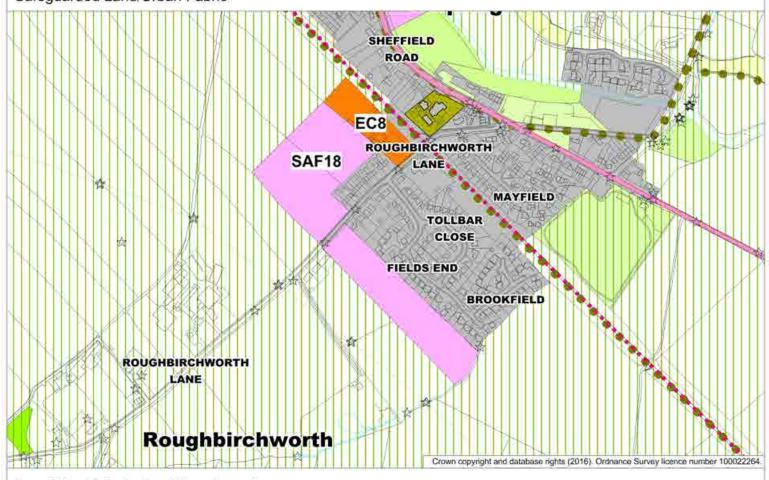


Local Plan Submission Minor Amendment: Site SAF7 Land between Stead Land and Sheffield Road, Hoyland Common Housing/Safeguarded Land/Greenspace

Proposed Map Change 40:

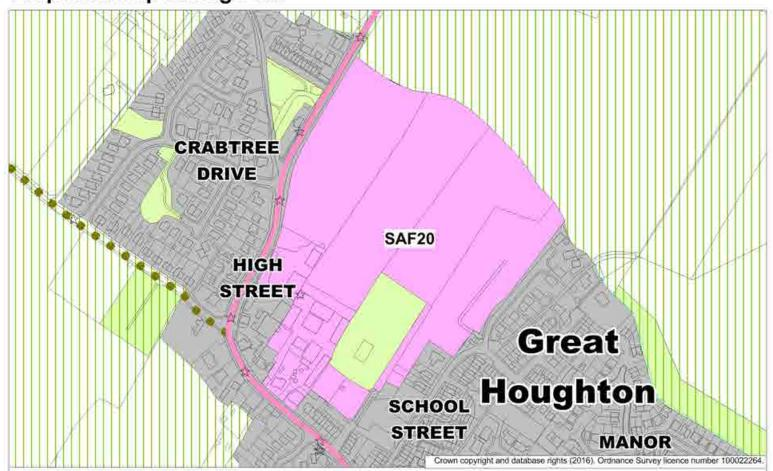


Local Plan Publication Consultation: Land off Roughbirchworth Lane, Oxspring Safeguarded Land/Urban Fabric

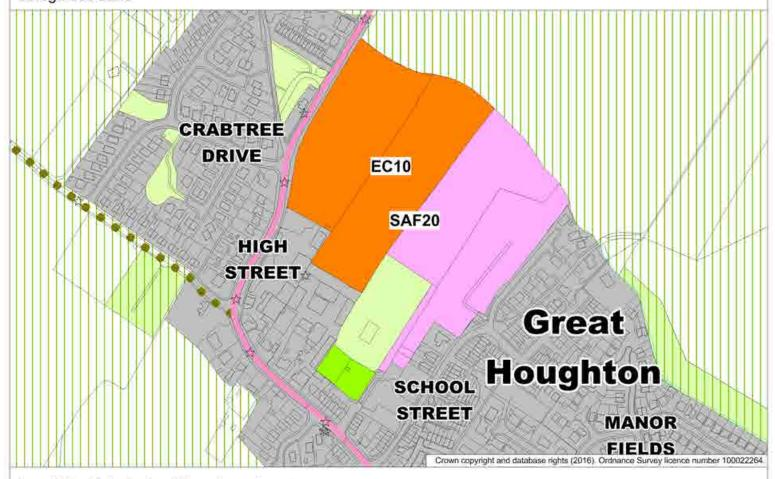


Local Plan Submission Minor Amendment: Land off Roughbirchworth Lane, Oxspring Housing Allocation

Proposed Map Change 43:

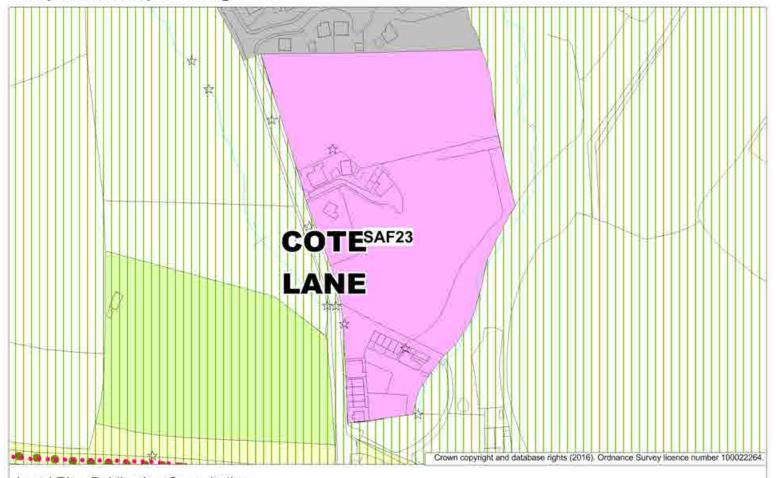


Local Plan Publication Consultation: Land off High Street, Great Houghton Safegarded Land

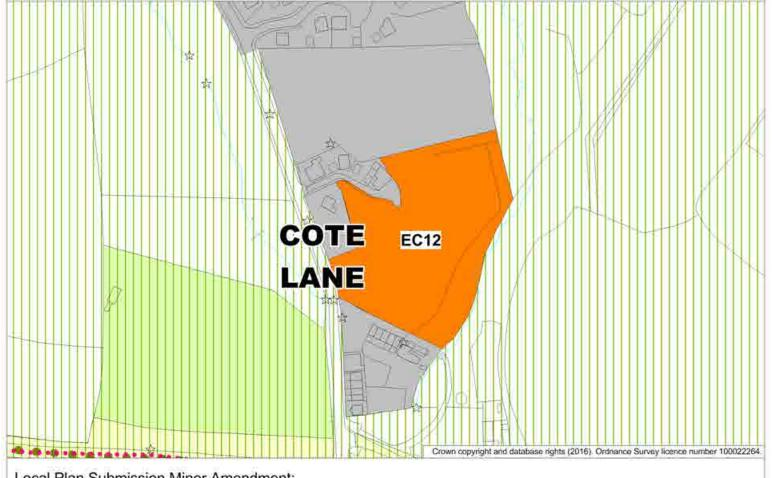


Local Plan Submission Minor Amendment: Land off High Street, Great Houghton Housing/Urban Fabric/Greenspace

Proposed Map Change 45:

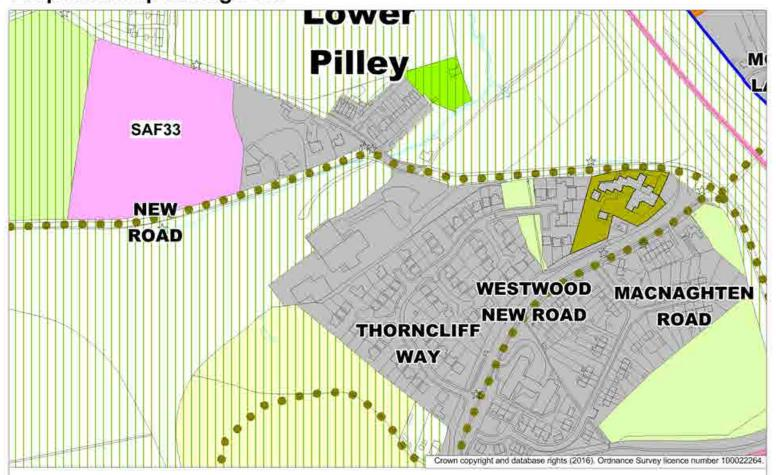


Local Plan Publication Consultation: Land off Cote Lane, Thurgoland Safeguarded Land

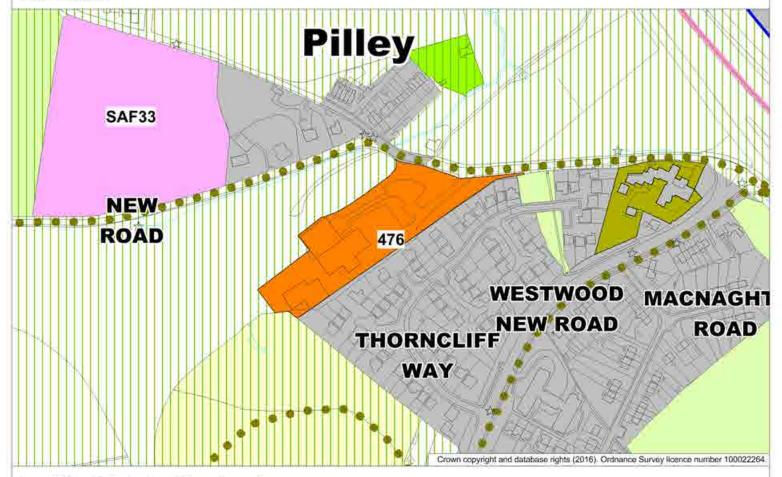


Local Plan Submission Minor Amendment: Land off Cote Lane, Thurgoland Housing Allocation/Urban Fabric

Proposed Map Change 46:

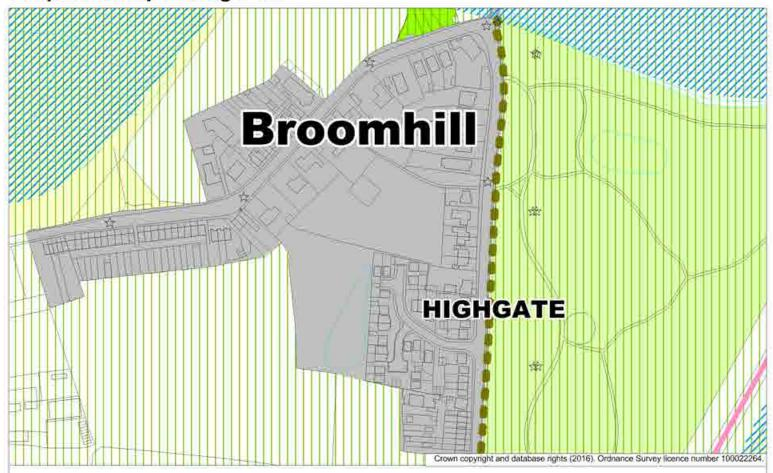


Local Plan Publication Consultation: Land off New Road, Tankersley Urban Fabric

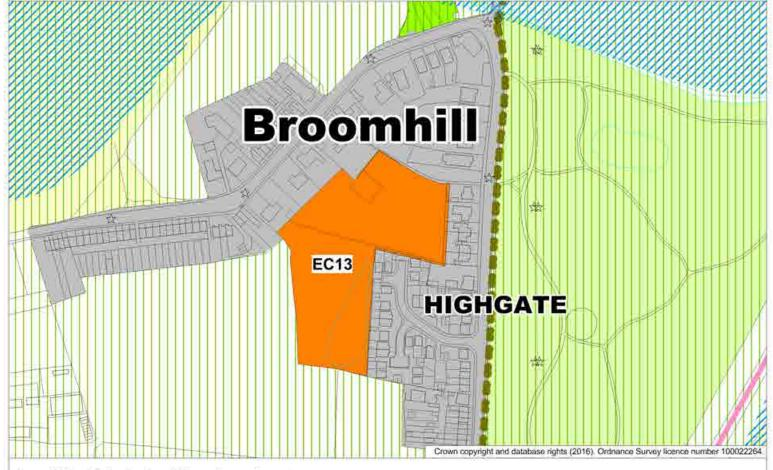


Local Plan Submission Minor Amendment: Land off New Road, Tankersley Housing Allocation

Proposed Map Change 47:

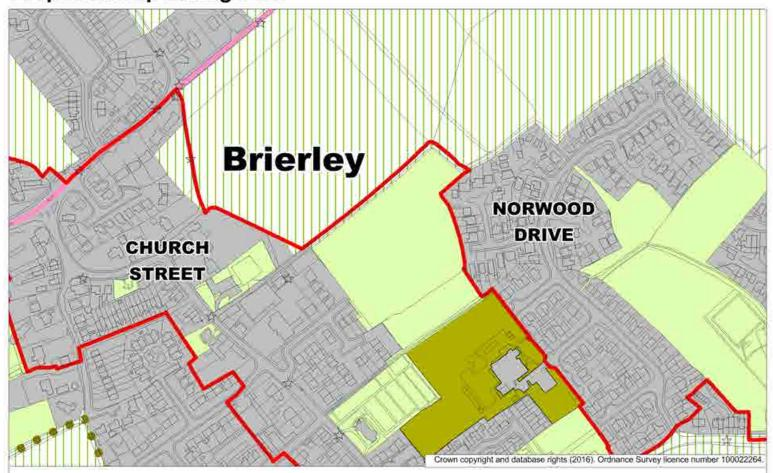


Local Plan Publication Consultation: Land at Everill Gate Farm, Broomhill Urban Fabric

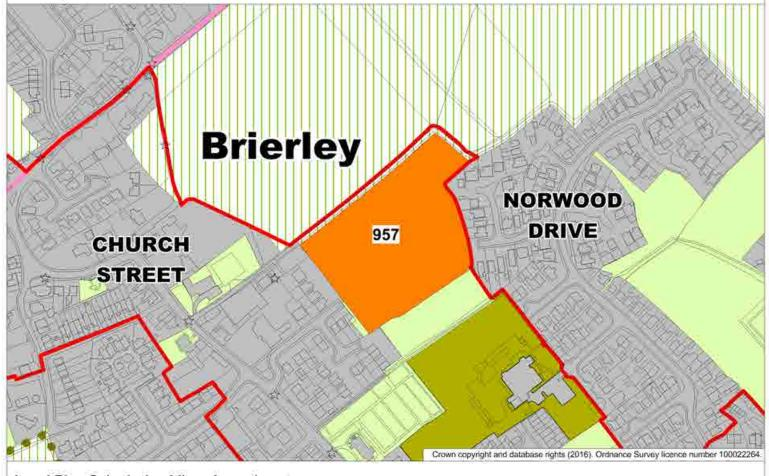


Local Plan Submission Minor Amendment: Land at Everill Gate Farm, Broomhill Housing Allocation

Proposed Map Change 48:

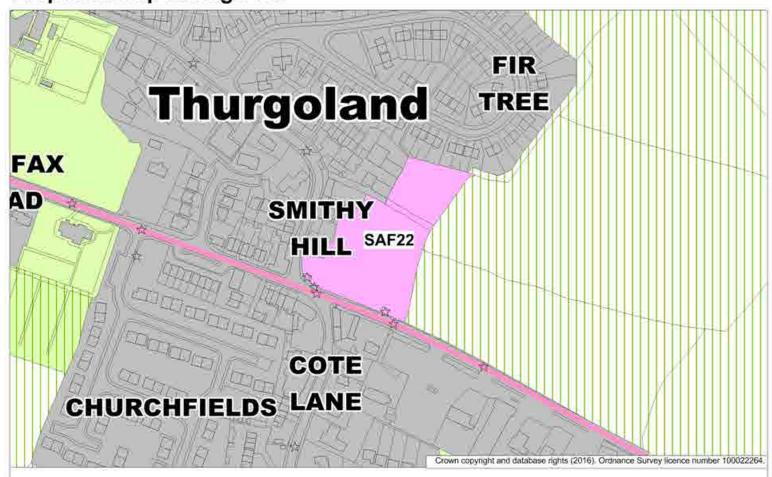


Local Plan Publication Consultation: Land at Hall Farm, Church Street, Brierley Greenspace

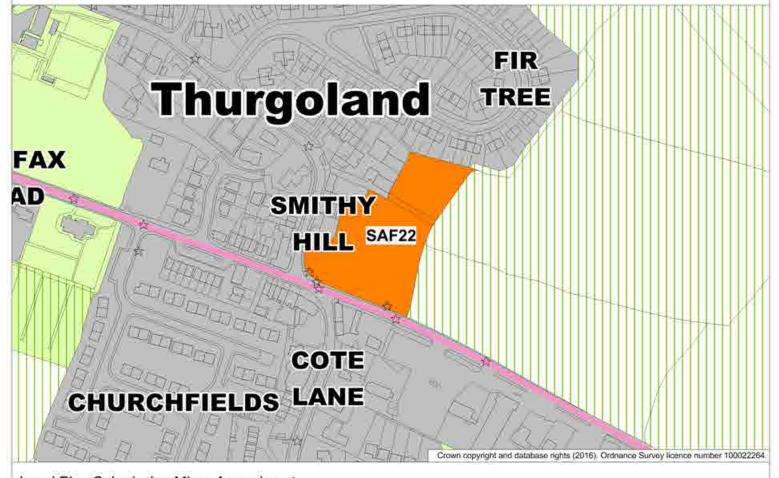


Local Plan Submission Minor Amendment: Land at Everill Gate Farm, Broomhill Housing Allocation

Proposed Map Change 49:

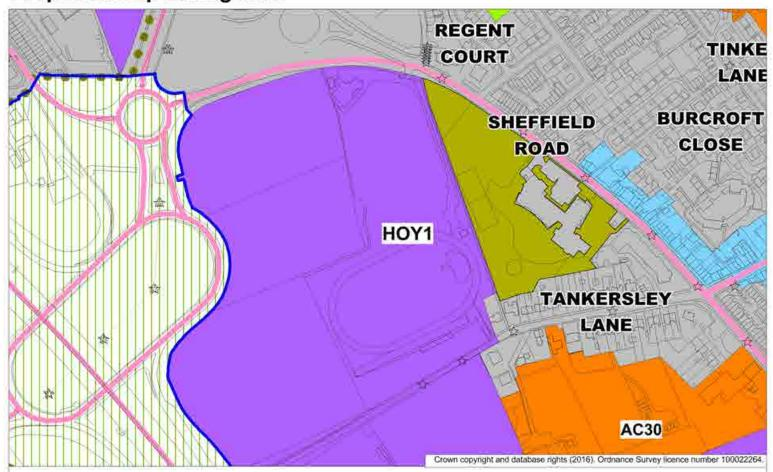


Local Plan Publication Consultation: Land North of Halifax Road, Thurgoland Safeguarded Land

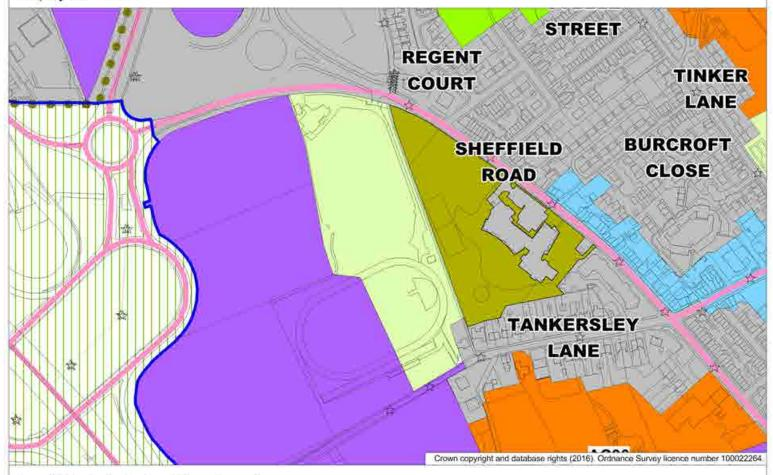


Local Plan Submission Minor Amendment: Land North of Halifax Road, Thurgoland Housing Allocation

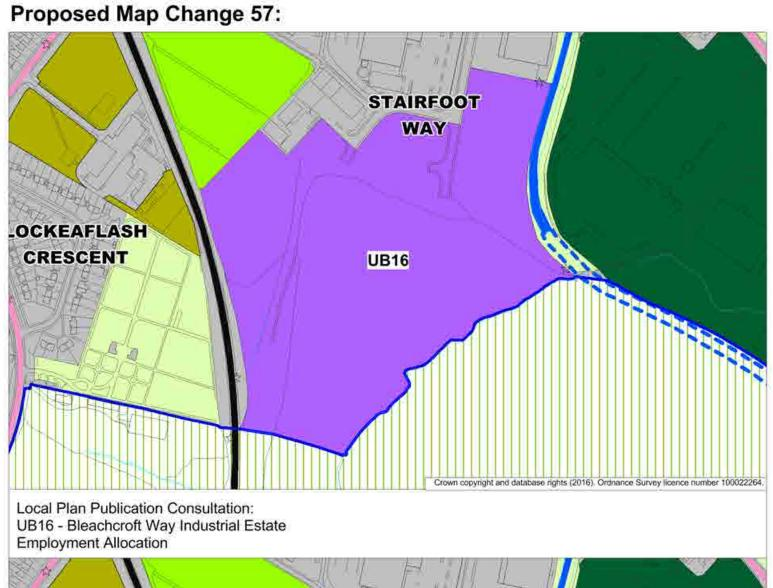
Proposed Map Change 50:

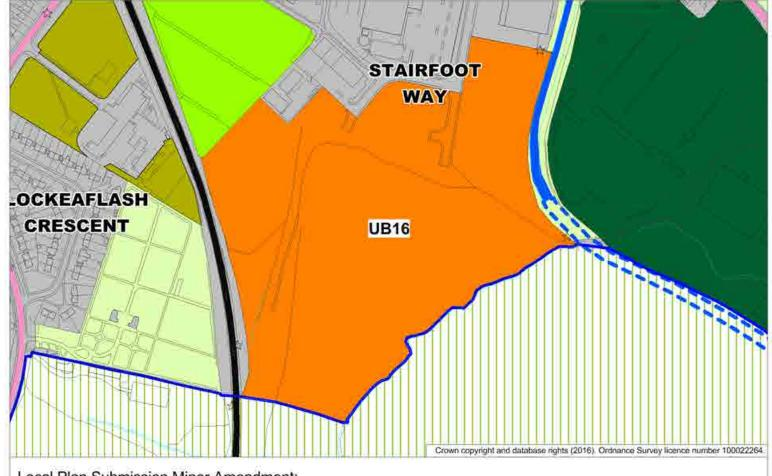


Local Plan Publication Consultation: HOY1 Land at Rockingham Sports Club, Sheffield Road, Hoyland Common Employment Land



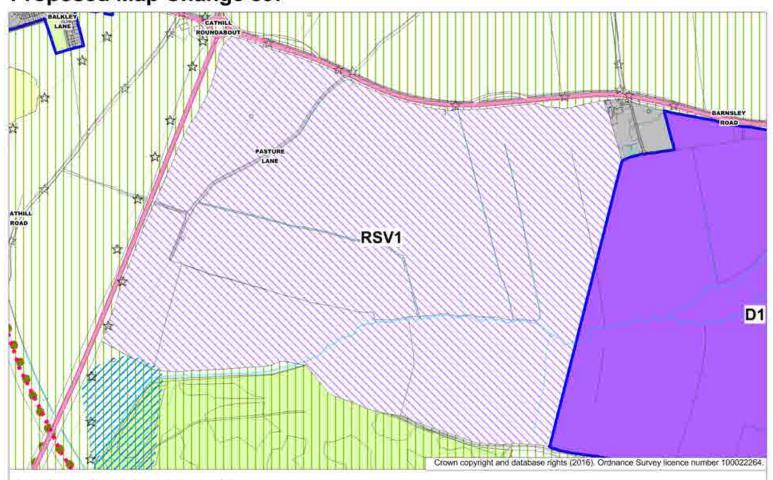
Local Plan Submission Minor Amendment: Land at Rockingham Sports Club, Sheffield Road, Hoyland Common Map change from Employment Land to part Greenspace



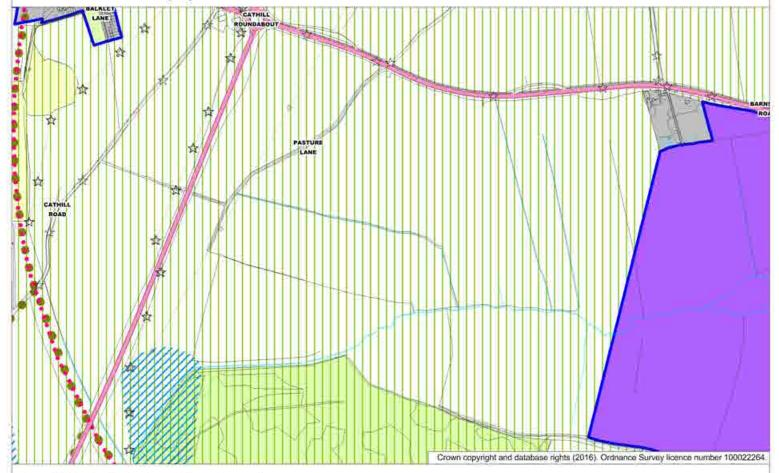


Local Plan Submission Minor Amendment: UB16 - Bleachcroft Way Industrial Estate Housing Allocation

Proposed Map Change 59:



Local Plan Publication Consultation: RSV1 - Land South of Dearne Valley Parkway Land Reserved for Employment



Local Plan Submission Minor Amendment: Land South of Dearne Valley Parkway Green Belt