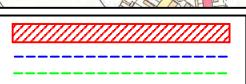
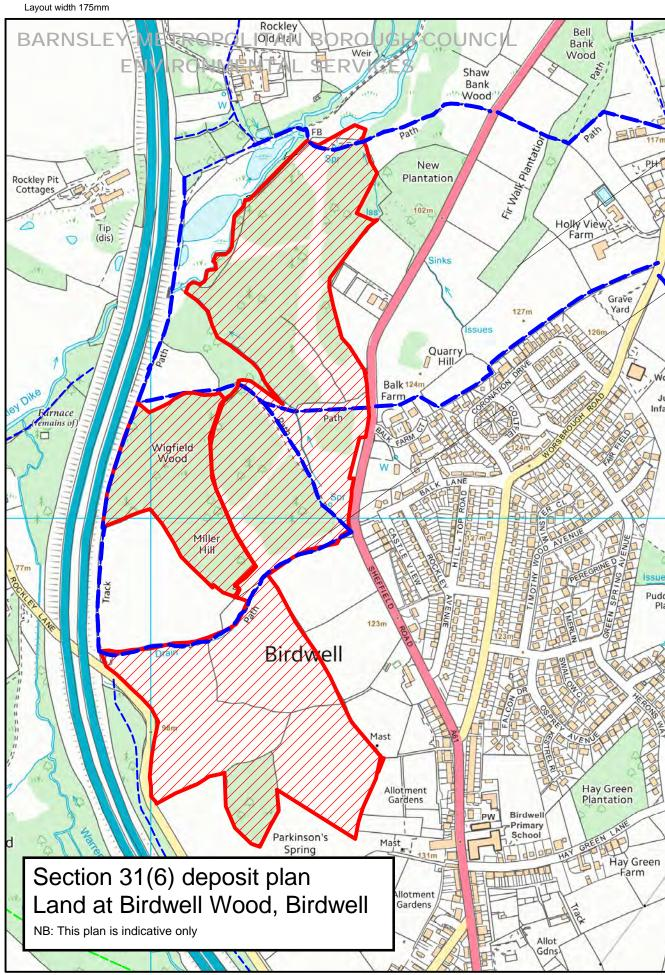
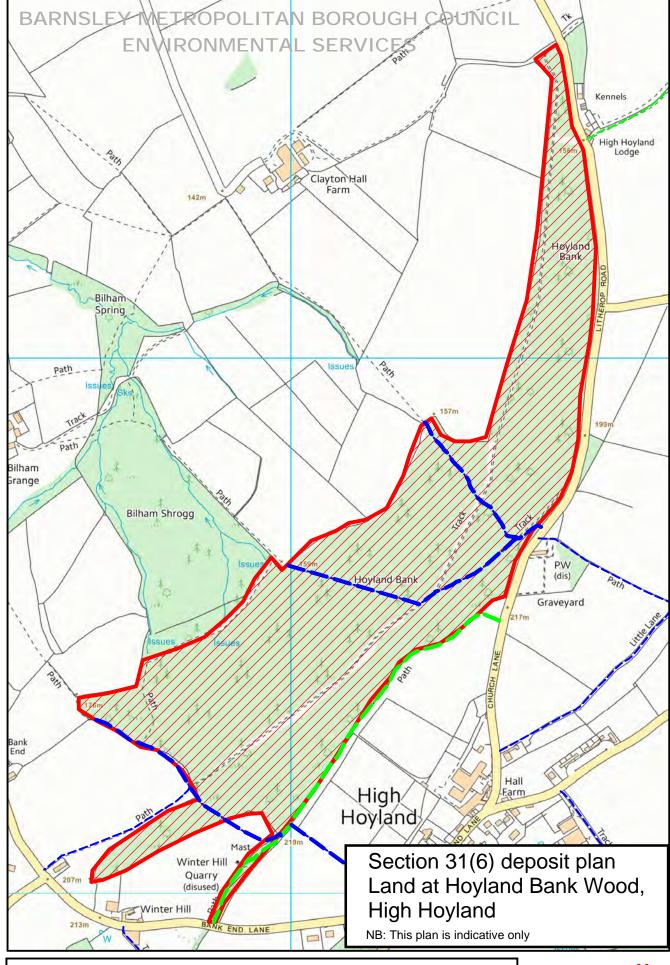
Numbers 1-8 no longer in use. Please see expired plans

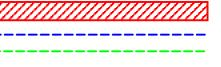
Barnsley MBC Licence Number 100022264





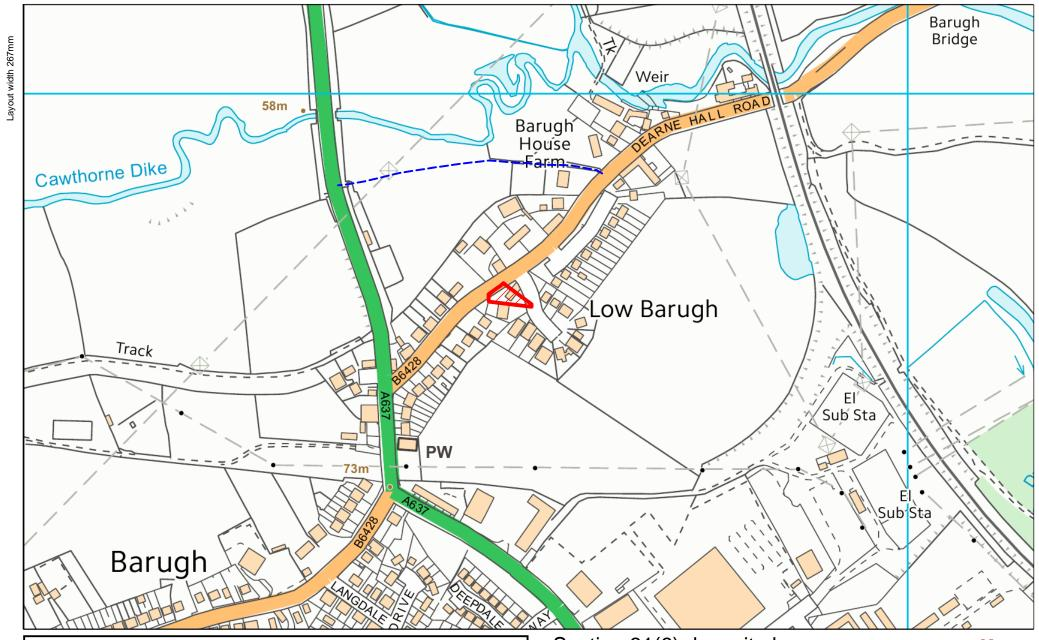








Numbers 11-13 no longer in use. Please see expired plans.



Section 31(6) deposit plan

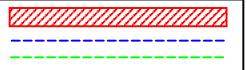
Land at 10 Dearne Hall Fold, Barugh Green



Numbers 15-17 no longer in use. Please see expired plans.

Section 31(6) deposit plan Land at Wortley

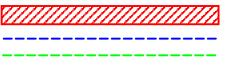
NB: This plan is indicative only



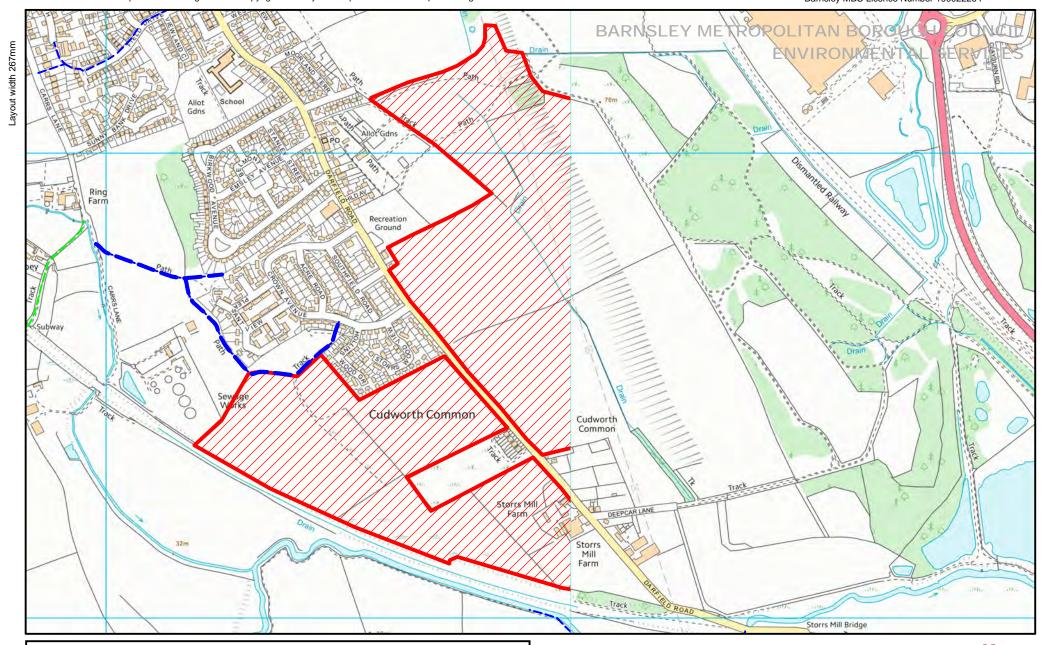




Layout width 175mm

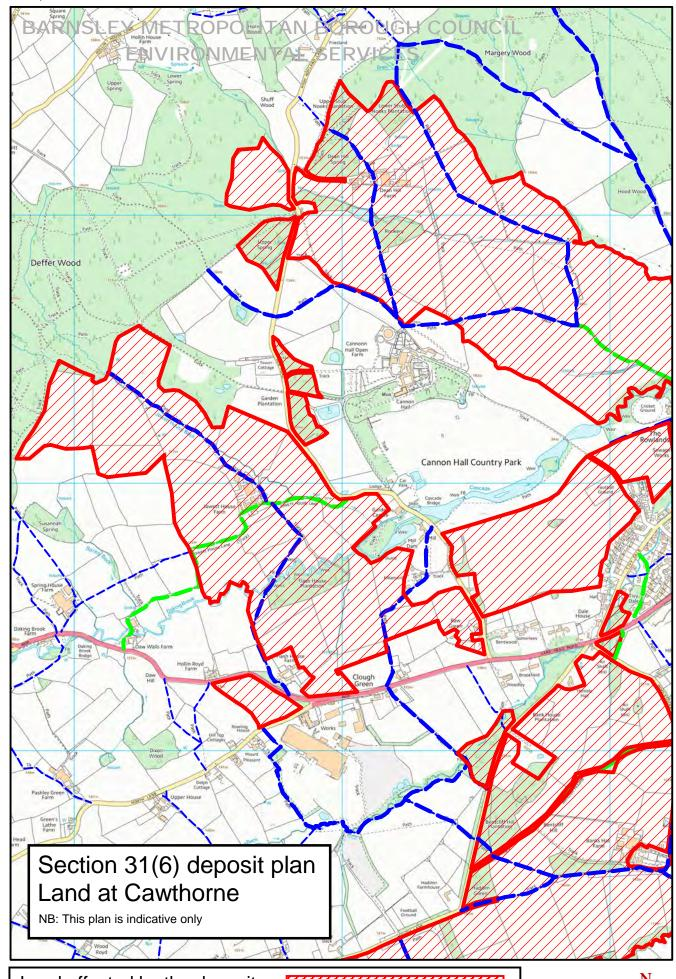


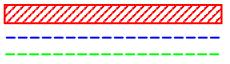




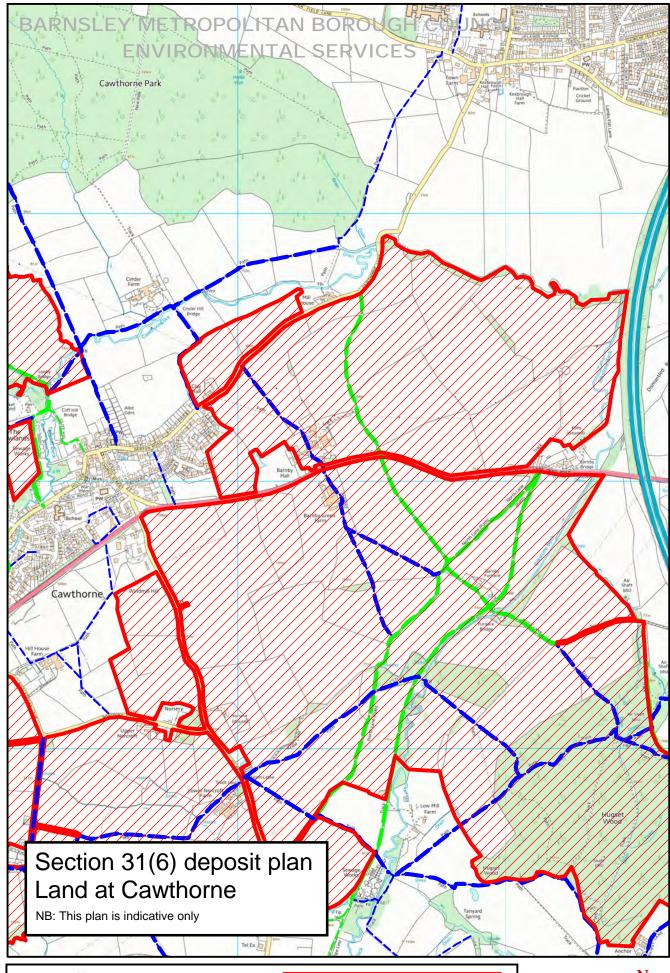
Section 31(6) deposit plan Land at Storrs Mill Farm, Cudworth






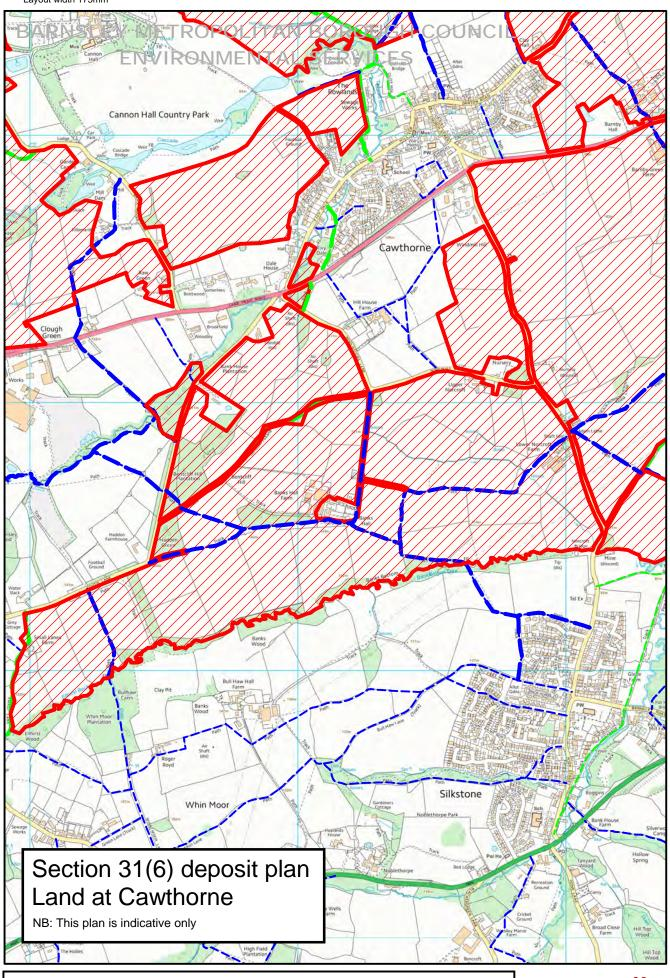


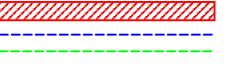




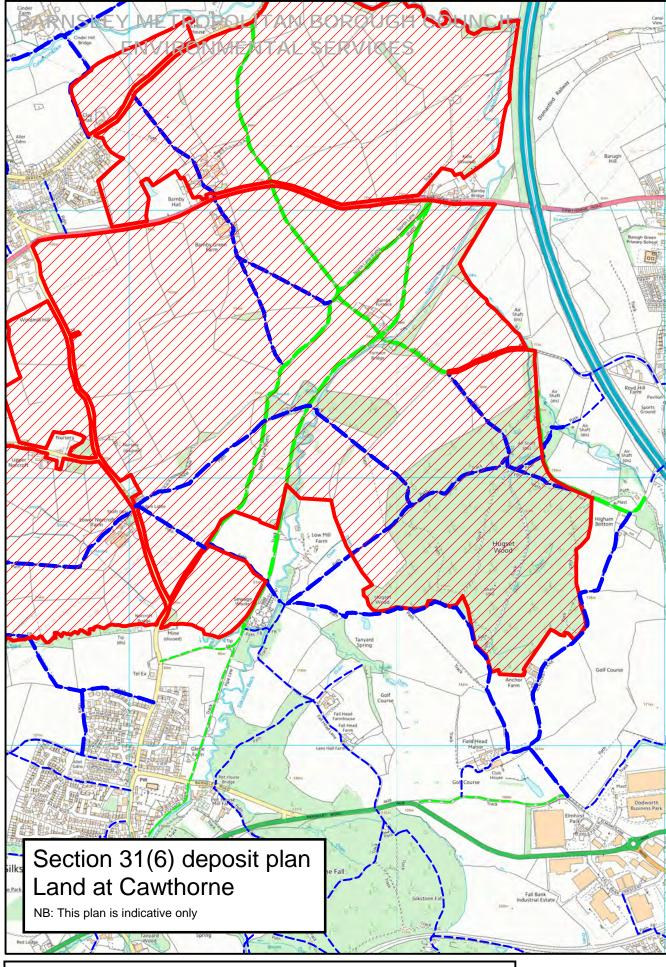


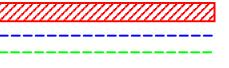




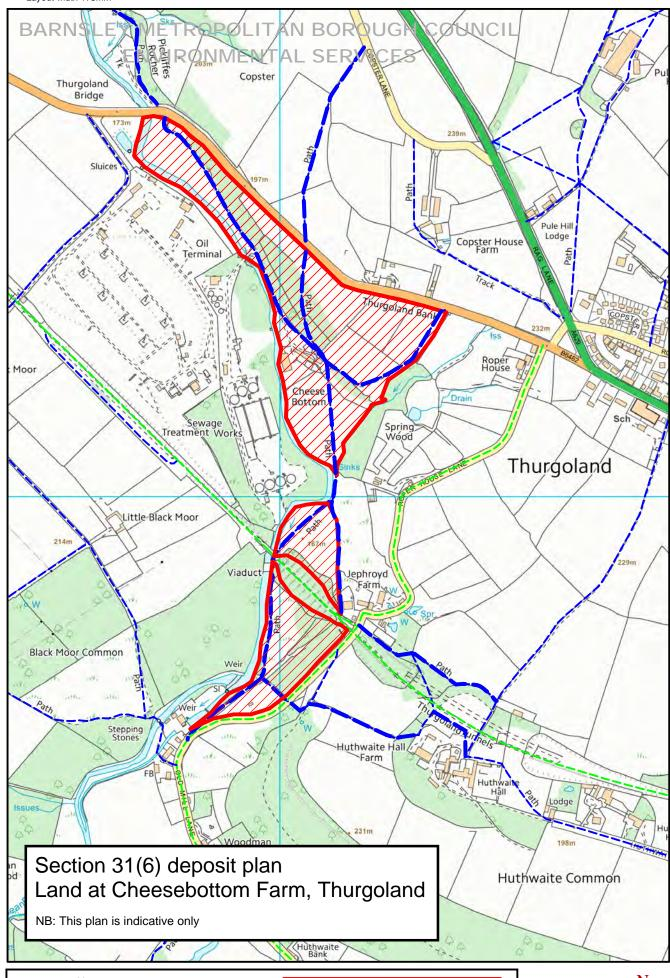




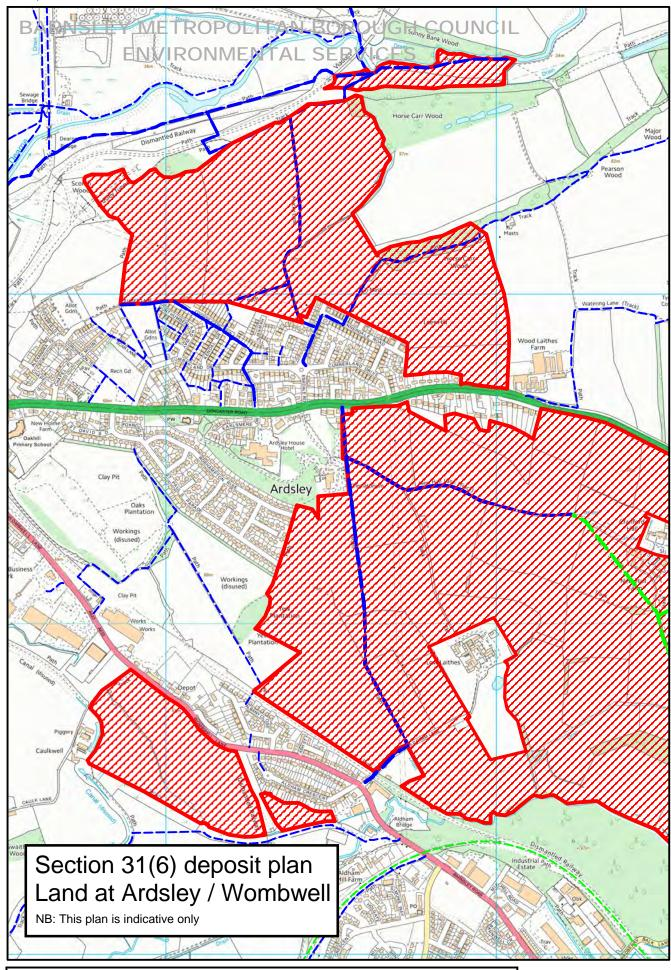


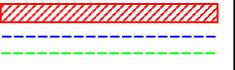




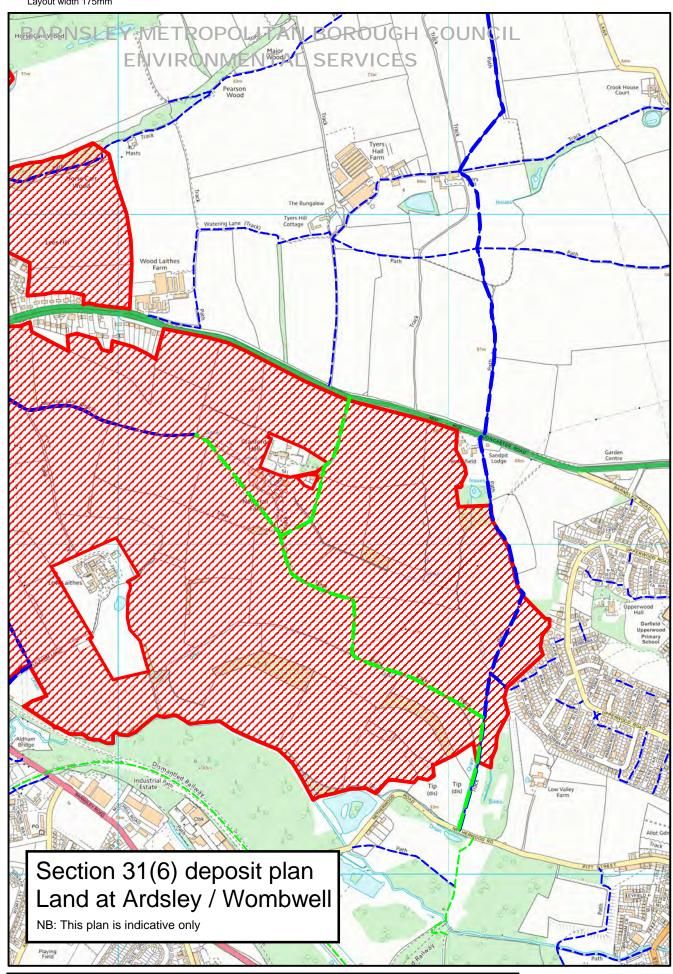


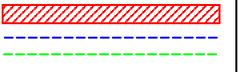




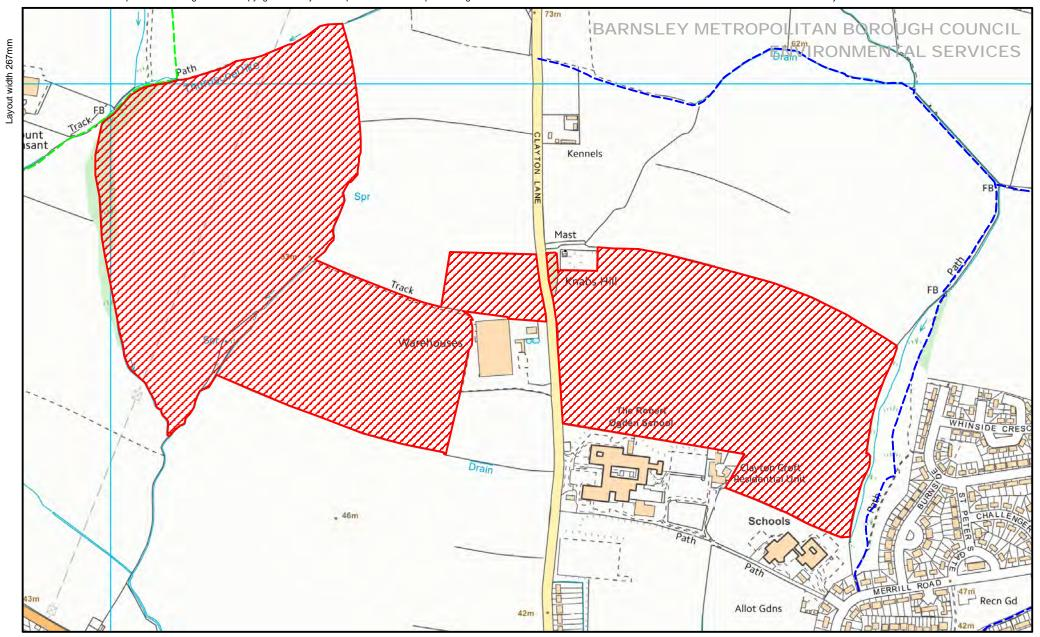










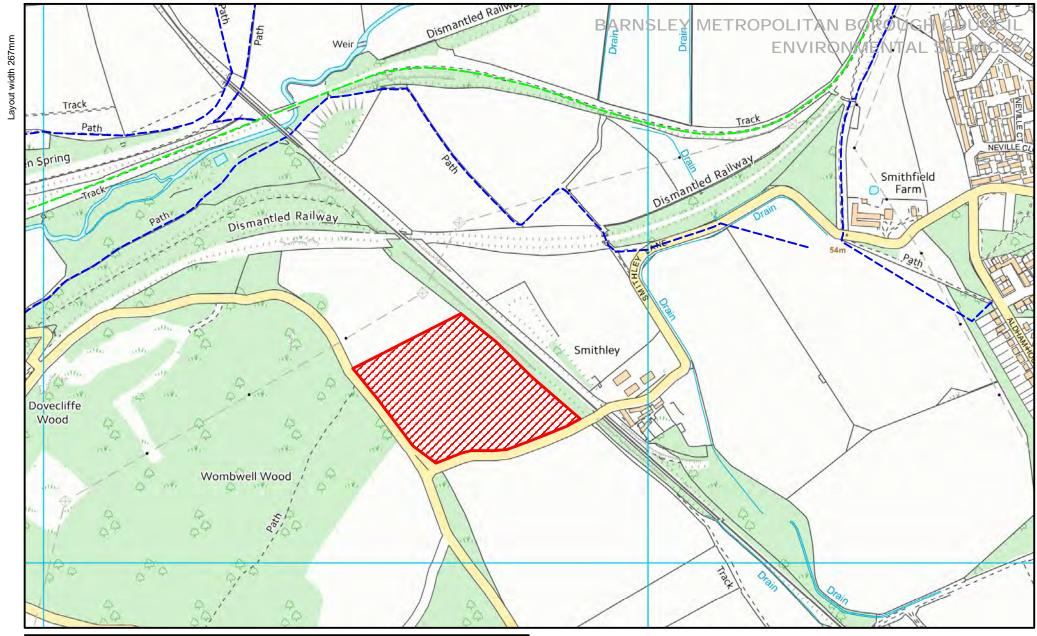


Land affected by the deposit Public Footpaths Public Bridleways

Section 31(6) deposit plan Land at Clayton Lane, Thurnscoe



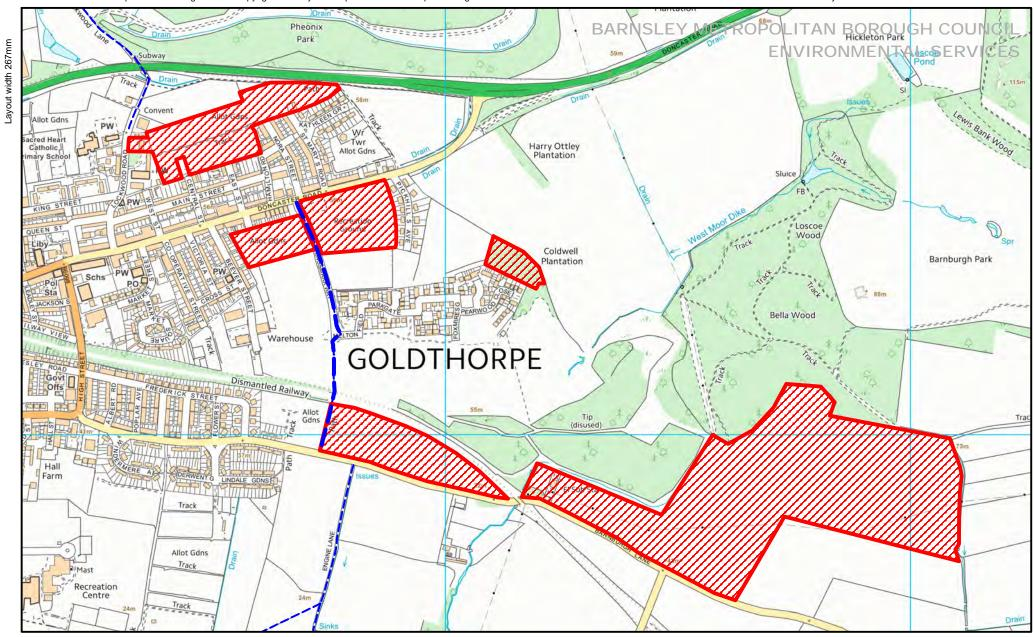
Unauthorised reproduction infringes Crown copyright and may lead to prosecution or civil proceedings.



Land affected by the deposit Public Footpaths Public Bridleways

Section 31(6) deposit plan Land at Smithley Lane, Wombwell

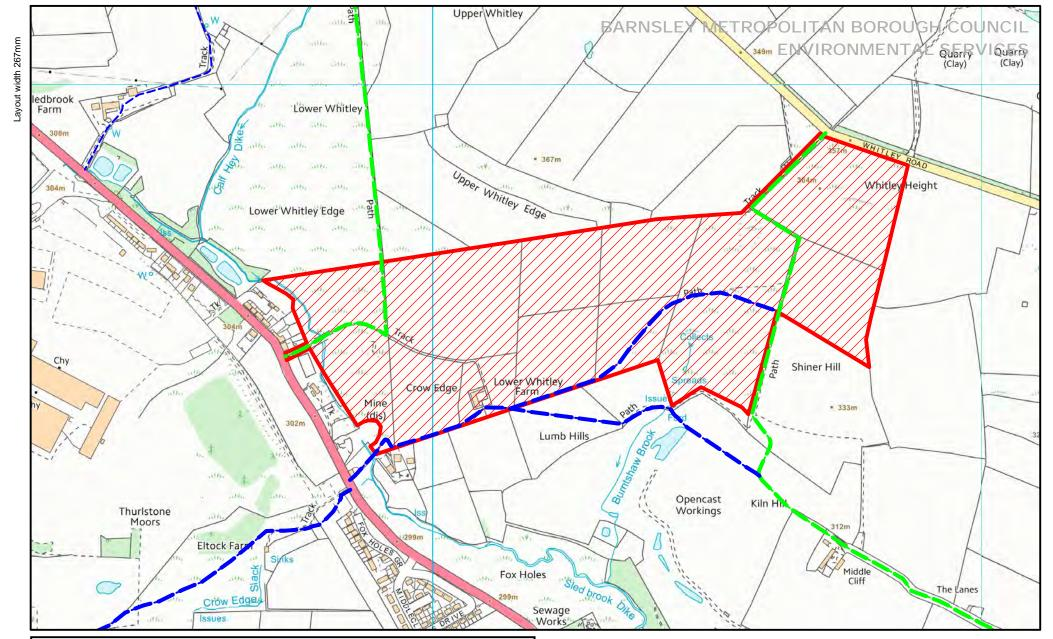




Land covered by the deposit Public Footpaths Public Bridleways

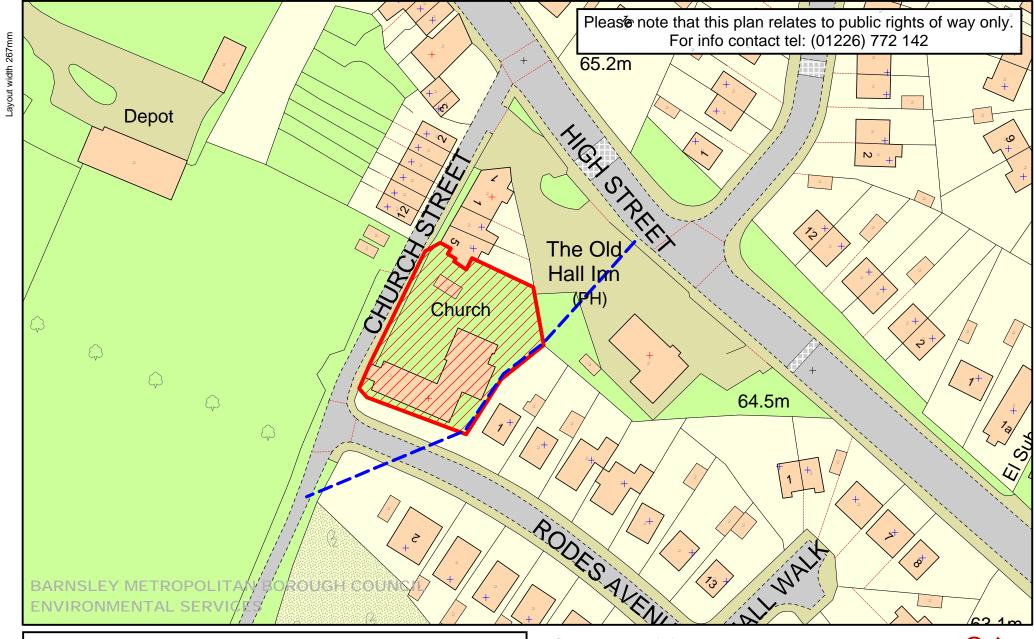
Section 31(6) deposit plan Land at Goldthorpe





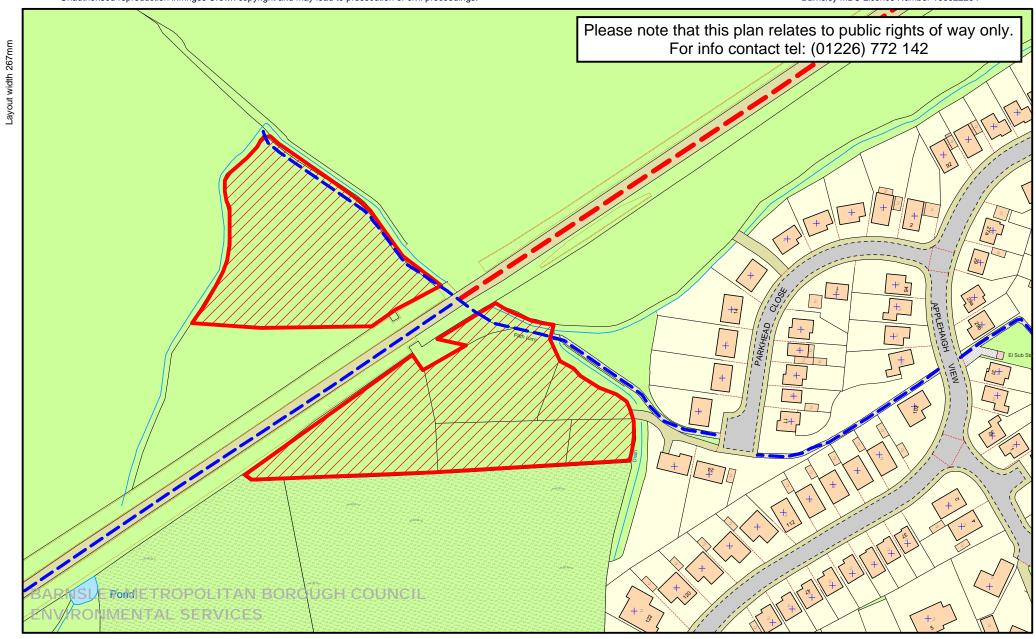
Section 31(6) deposit plan Land at Lower Whitley Farm, Crow Edge





Section 31(6) [Highways Act 1980] plan: land at Church Street, Great Houghton

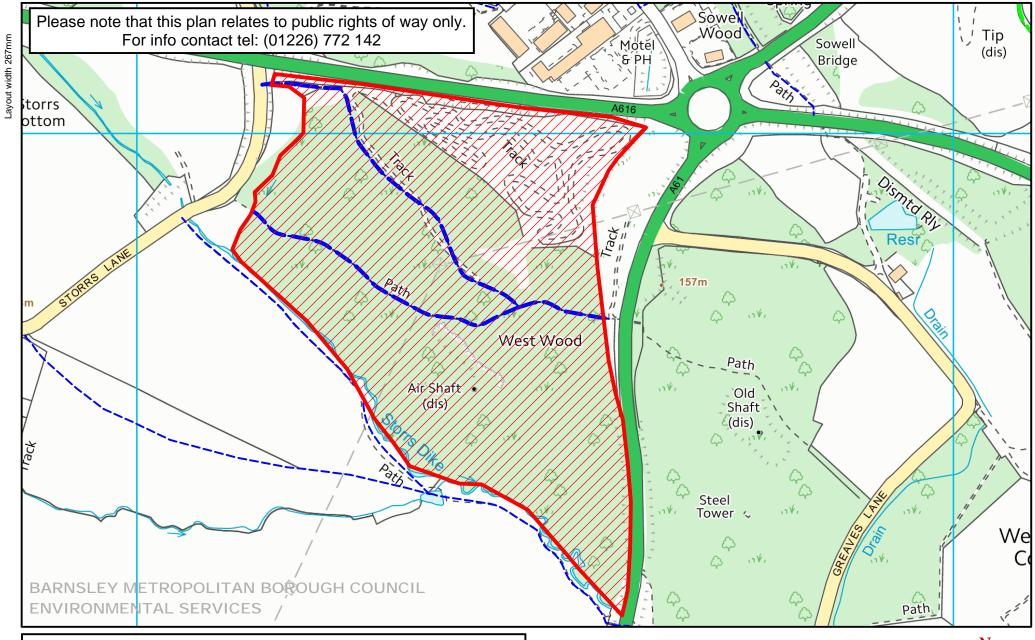
%



Land affected by the deposit Public Footpaths (unaffected) Permissive Paths (unaffected)

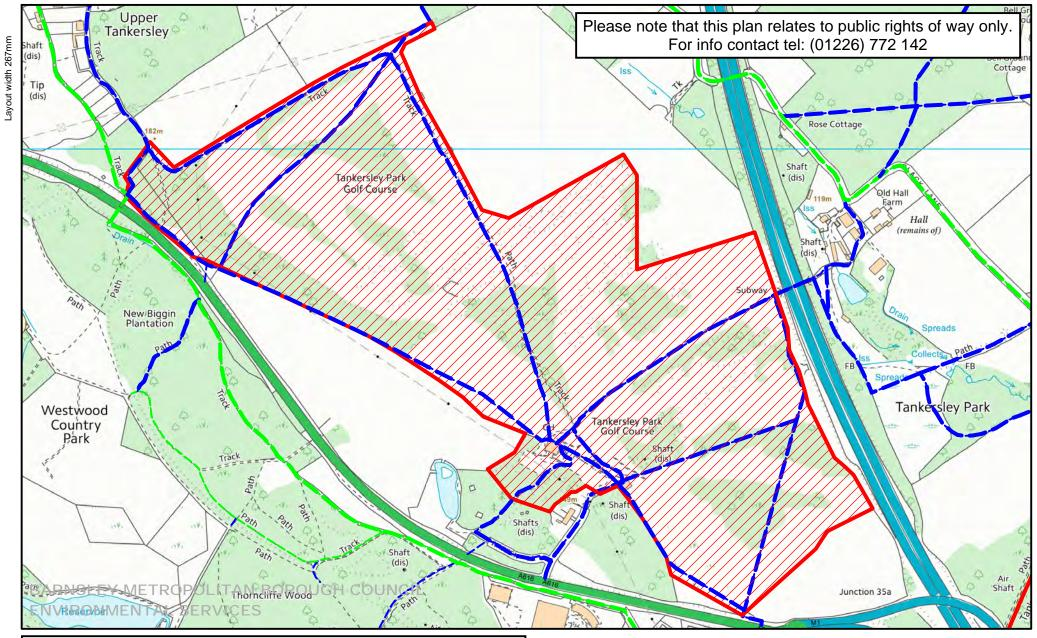
Section 31(6) [Highways Act 1980] plan: land Off Parkhead Close, Royston

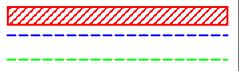
%



Section 31(6) [Highways Act 1980] plan: land at West Wood, Tankersley

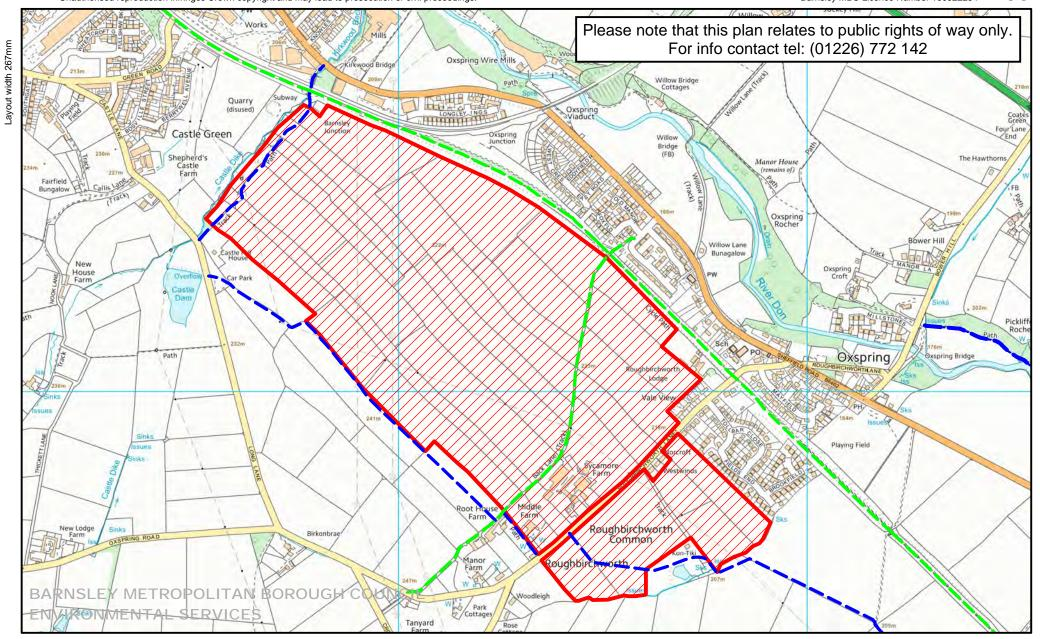






Section 31(6) [Highways Act 1980] plan: land at Tankersley Park Golf Club

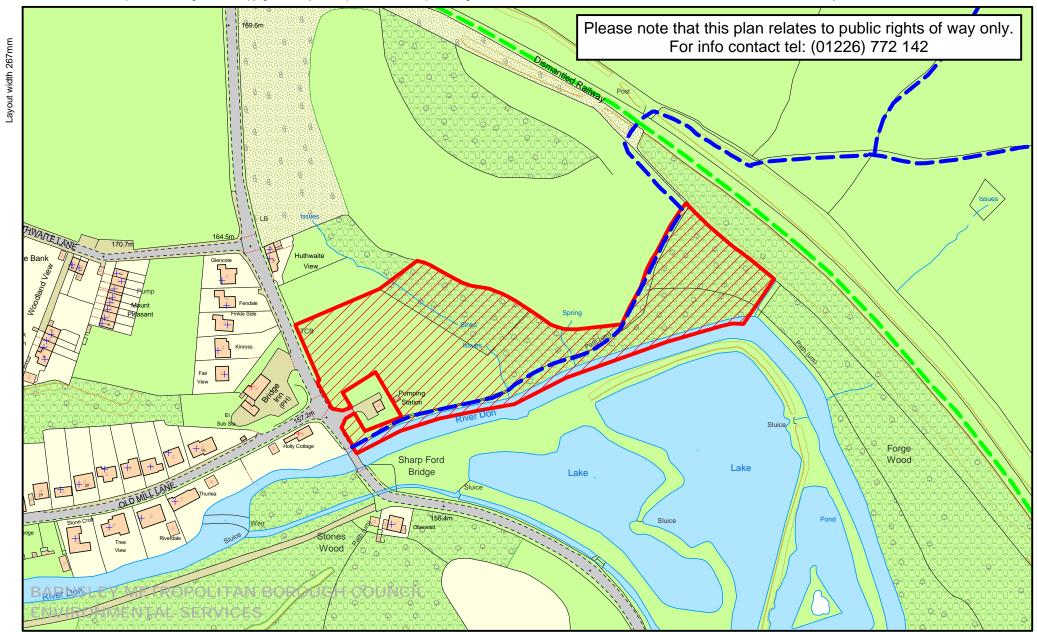


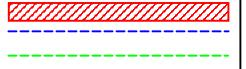




Section 31(6) [Highways Act 1980] plan: land at Oxspring

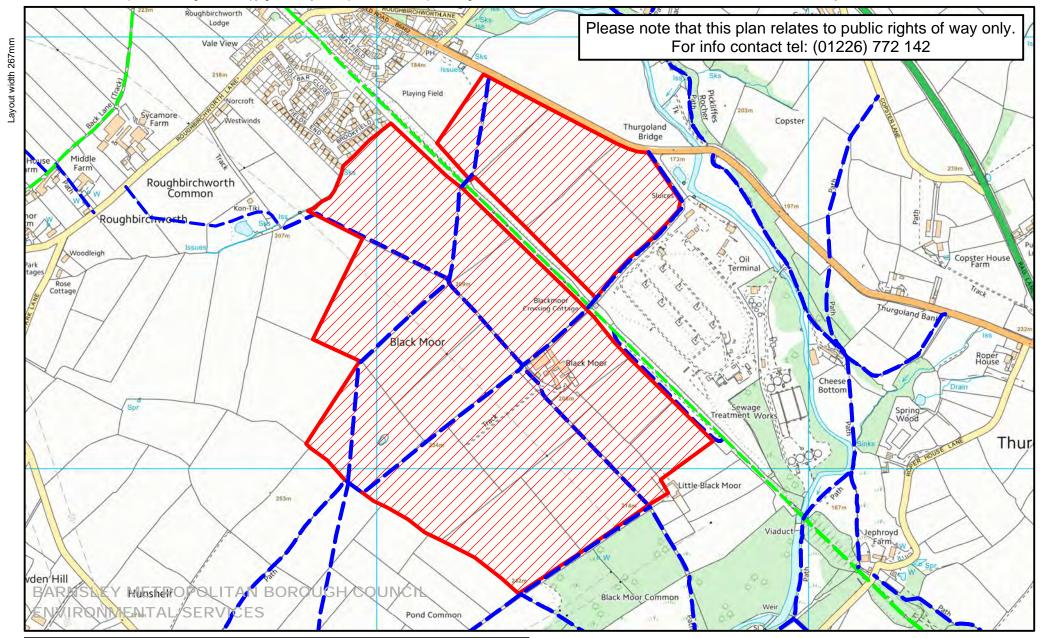






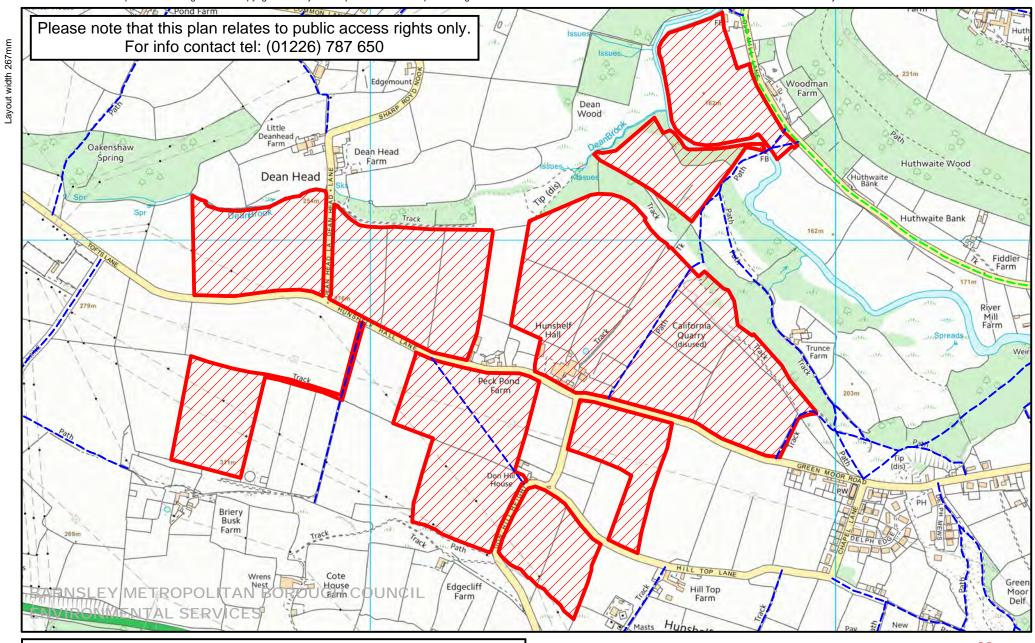
Section 31(6) [Highways Act 1980] plan: land at Cote Lane, Thurgoland

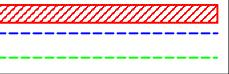




Section 31(6) [Highways Act 1980] plan: land at Black Moor, Oxspring

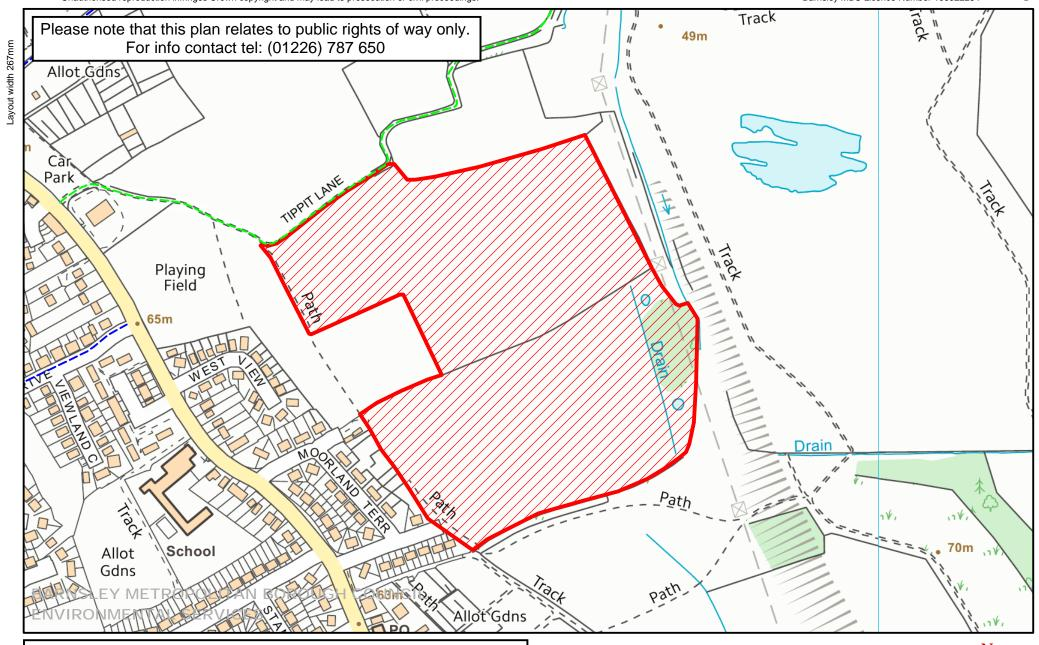






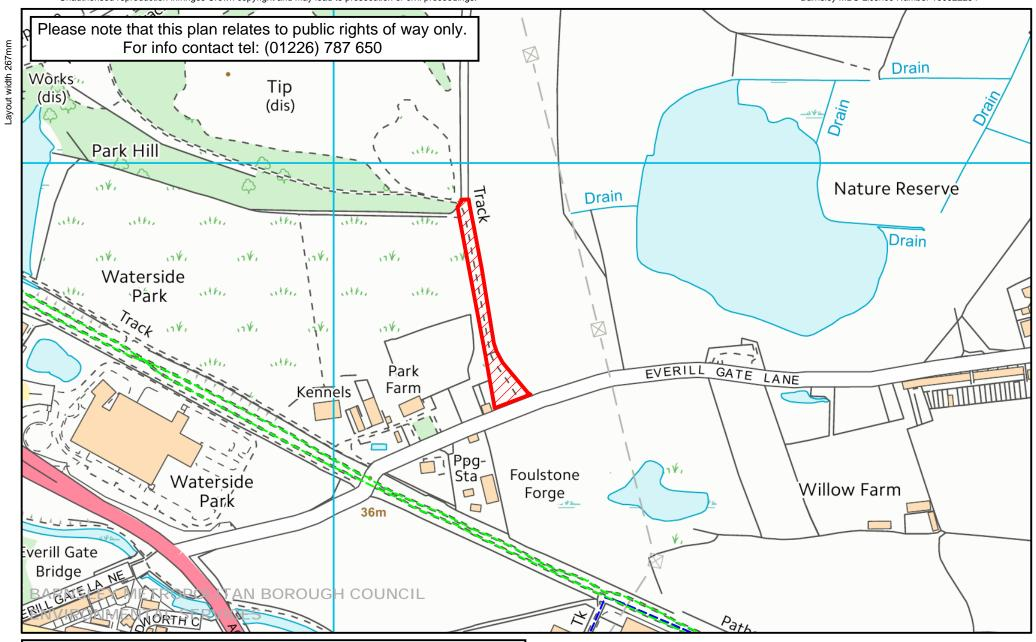
Section 31(6) [Highways Act 1980] plan: land at Hunshelf Hall Farm





Section 31(6) [Highways Act 1980] plan: land east of Darfield Road, Cudworth





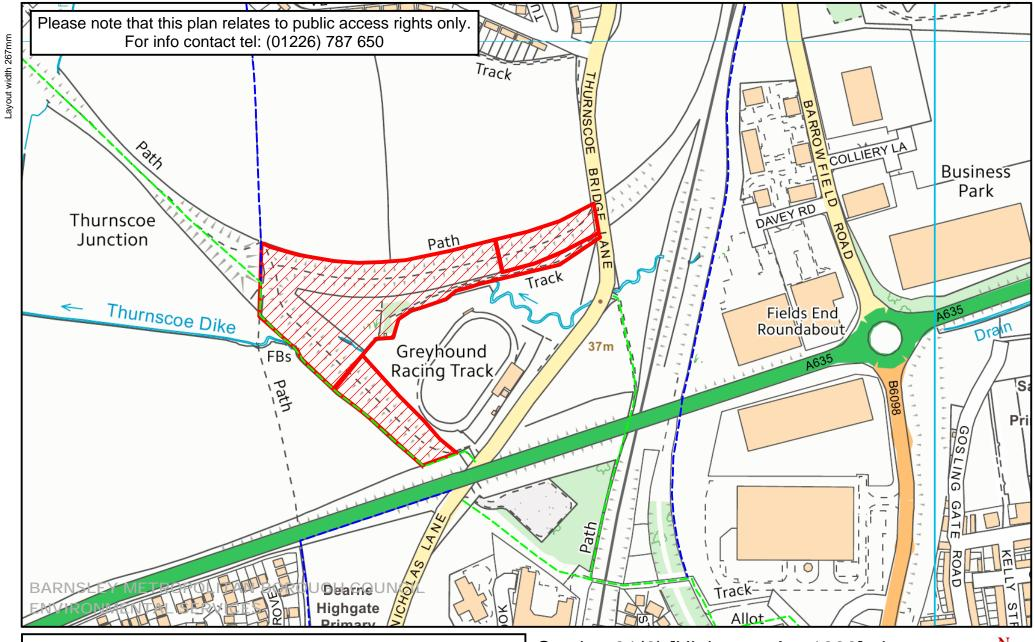
Section 31(6) [Highways Act 1980] plan: land off Everill Gate Lane, Wombwell



Layout width 267mm

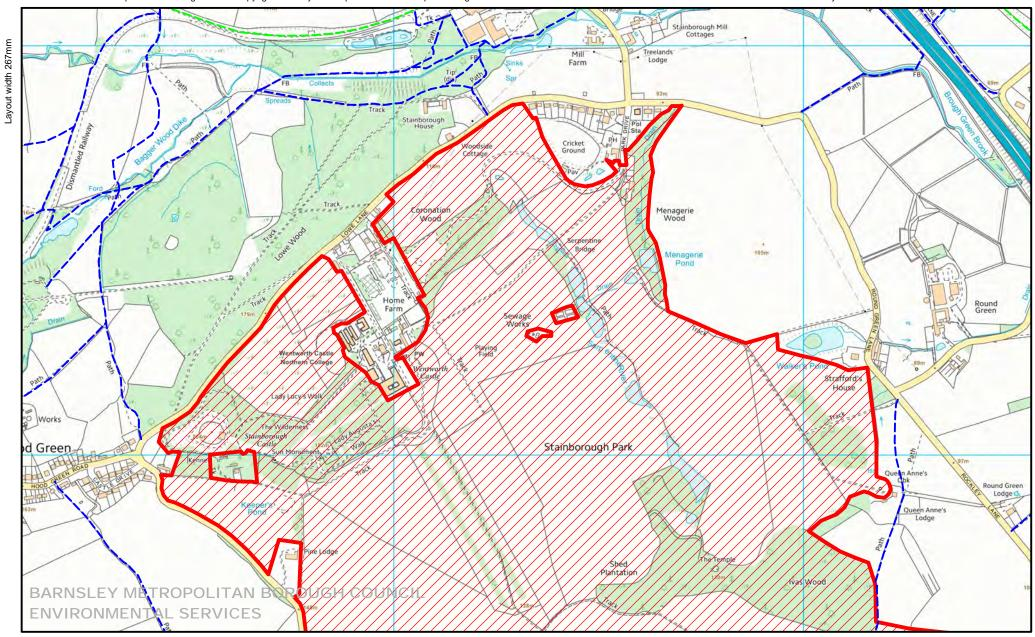
Section 31(6) [Highways Act 1980] plan: land off Westwood New Road at Howbrook





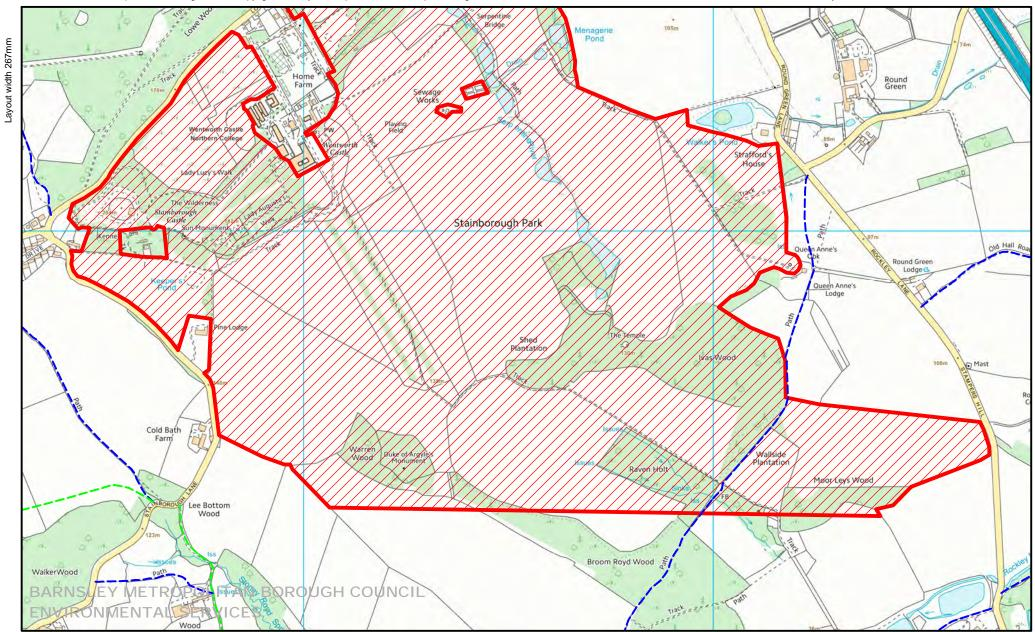
Section 31(6) [Highways Act 1980] plan: disused railway line at Thurnscoe / Goldthorpe





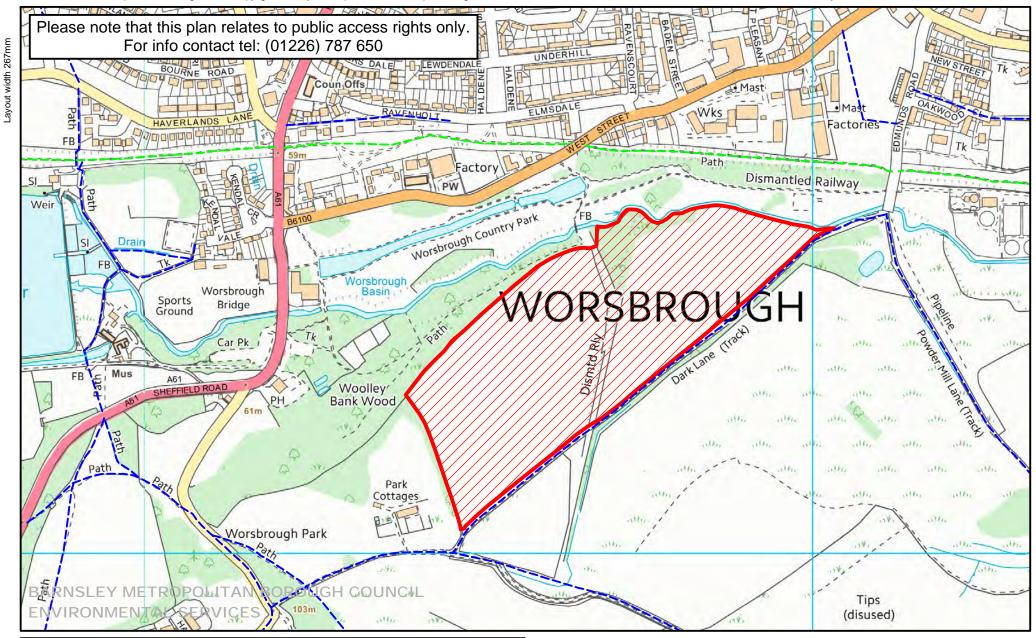
Section 31(6) [Highways Act 1980] plan: land at Wentworth Castle, Stainborough





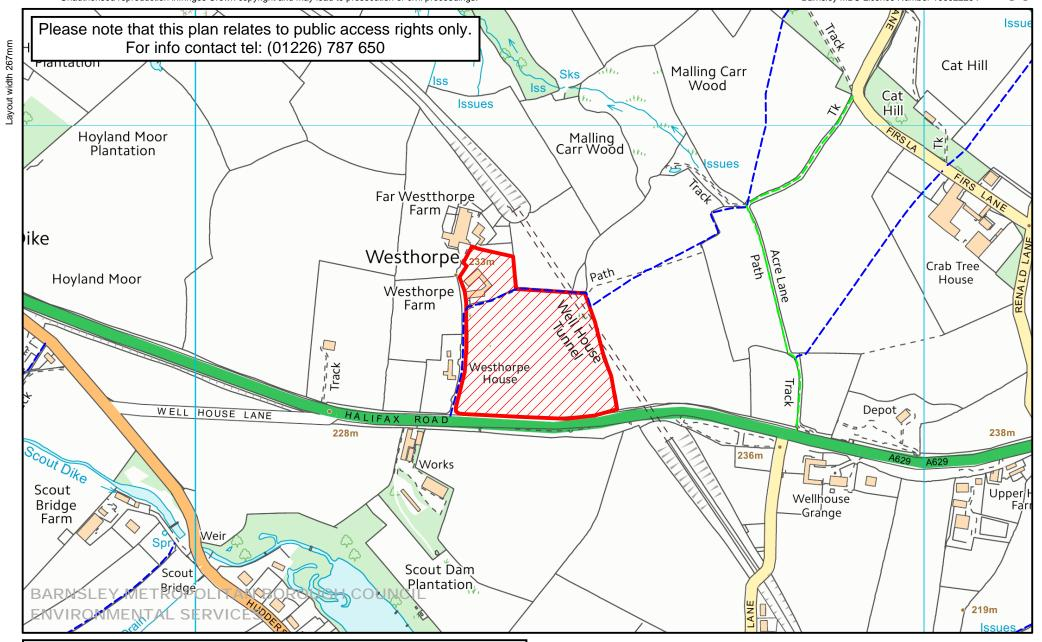
Section 31(6) [Highways Act 1980] plan: land at Wentworth Castle, Stainborough





Section 31(6) [Highways Act 1980] plan: land off Dark Lane, Worsbrough



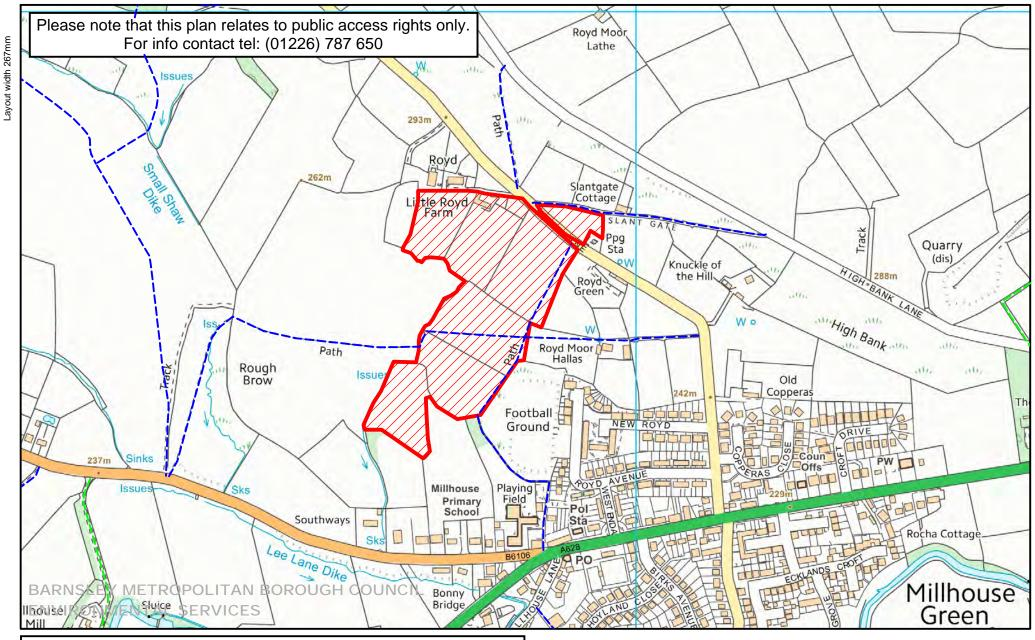


Section 31(6) [Highways Act 1980] plan: land at Hunshelf Hall Farm



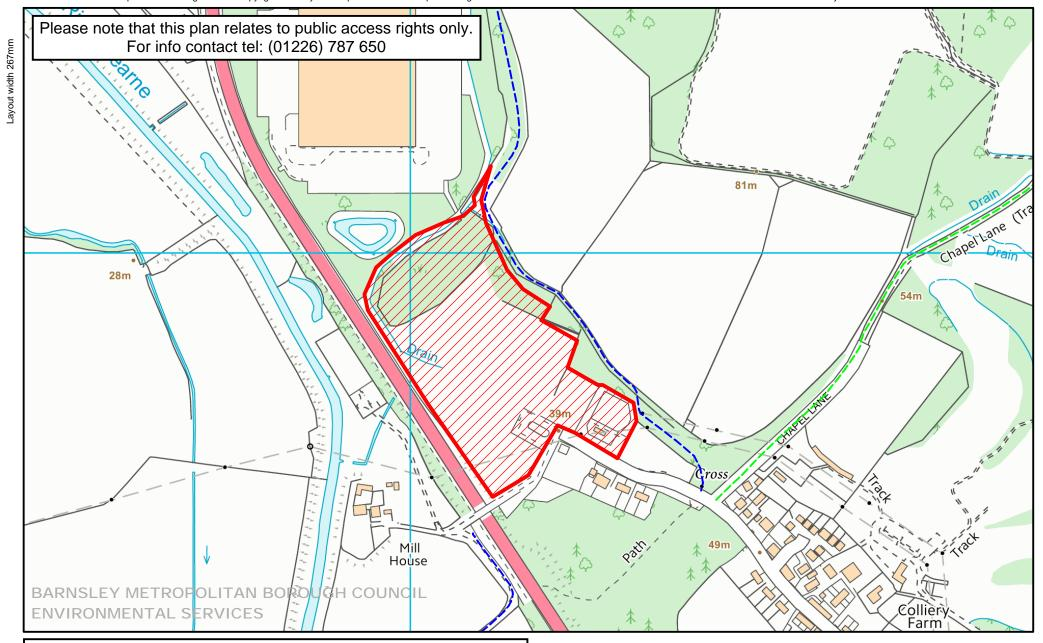
Section 31(6) [Highways Act 1980] plan: land at Cudworth Common





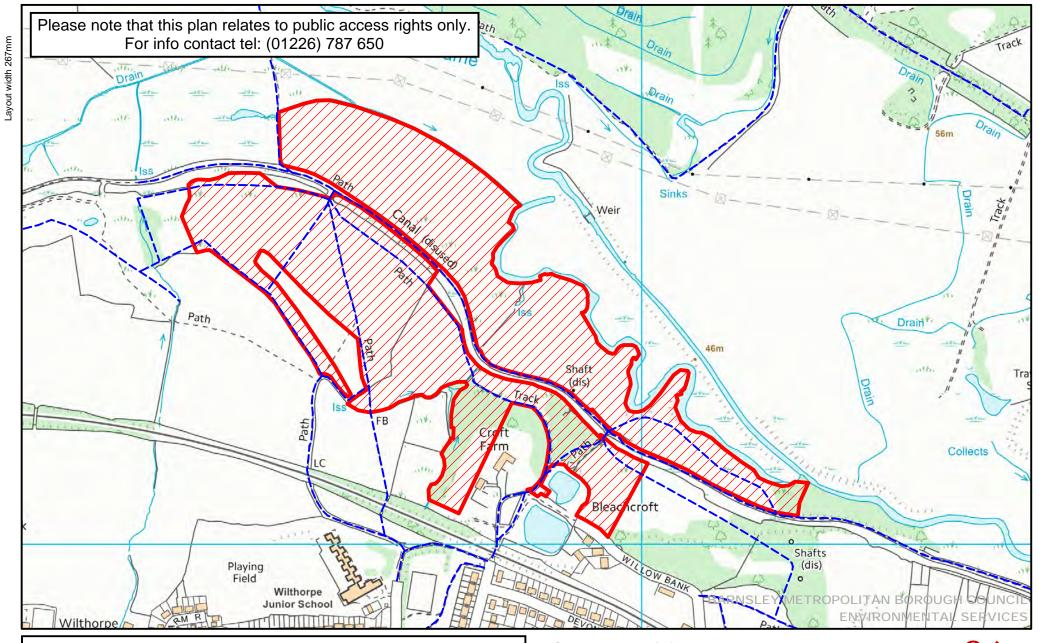
Section 31(6) [Highways Act 1980] plan: land at Little Royd Farm

%



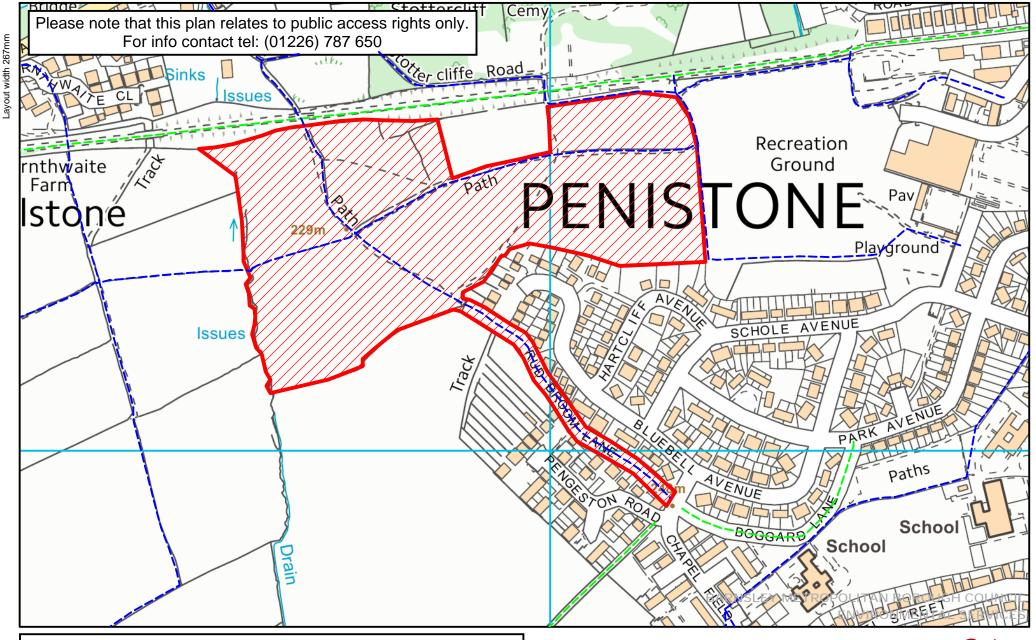
Section 31(6) [Highways Act 1980] plan: land at the former Houghton Main





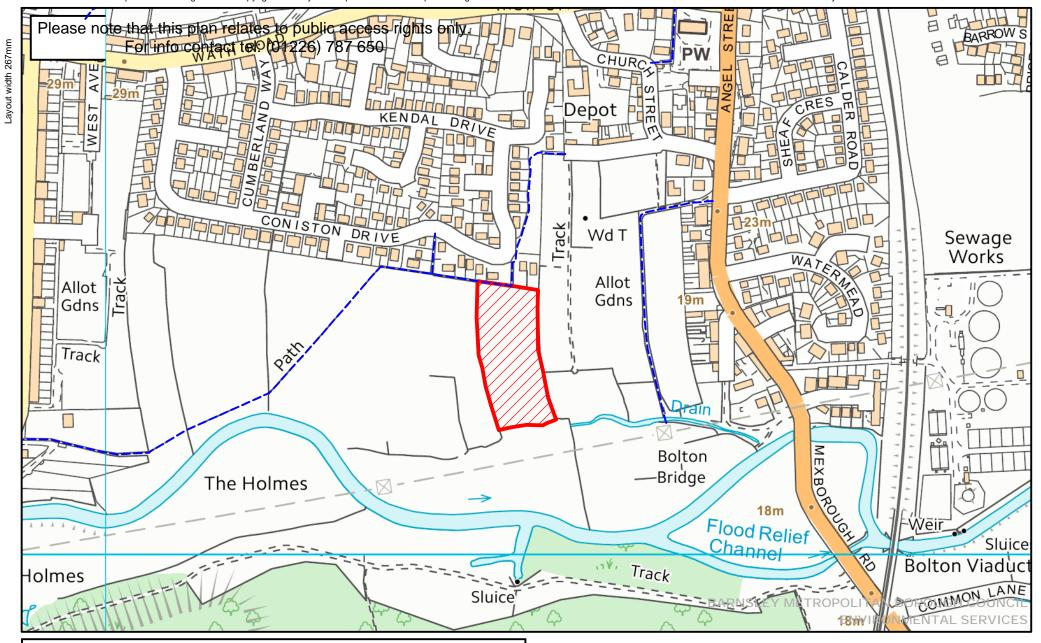
Section 31(6) [Highways Act 1980] plan: land at Willow Bank





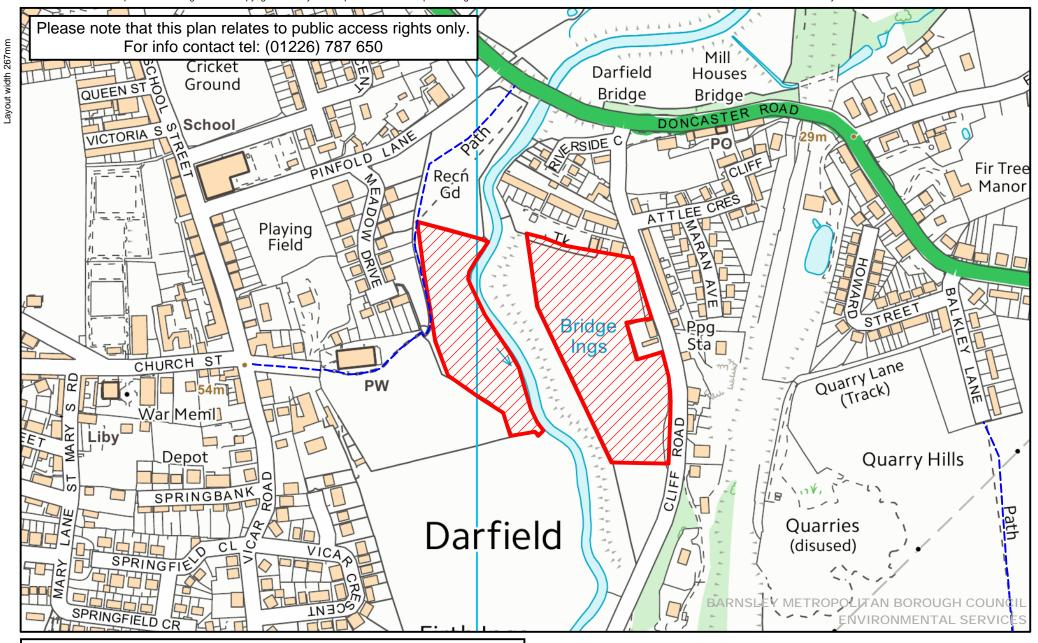
Section 31(6) [Highways Act 1980] plan: land at Penistone Showground





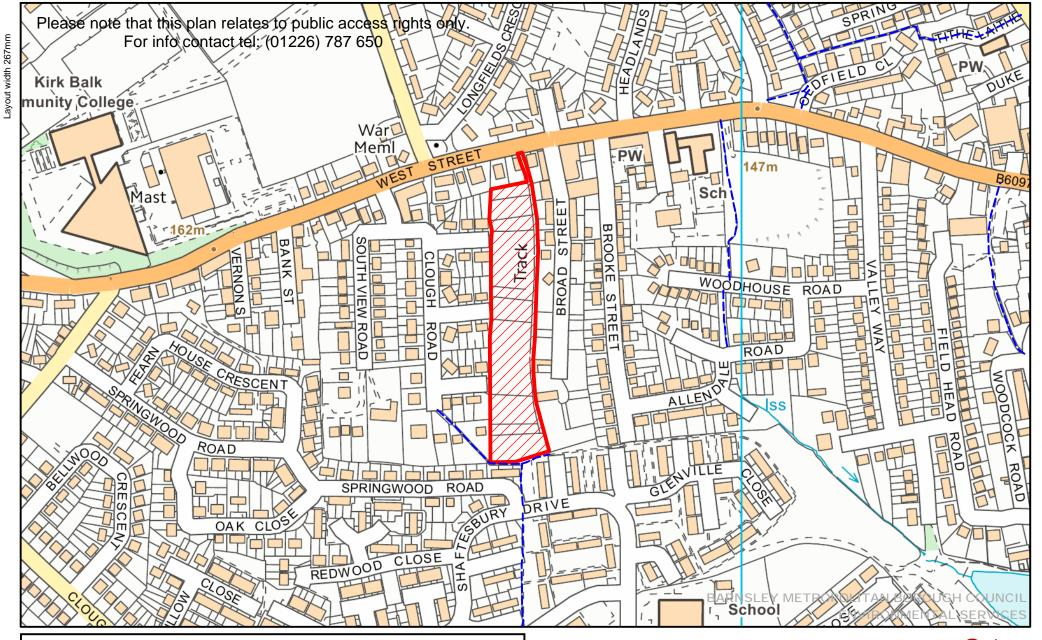
Section 31(6) [Highways Act 1980] plan: land south of Coniston Drive, Bolton





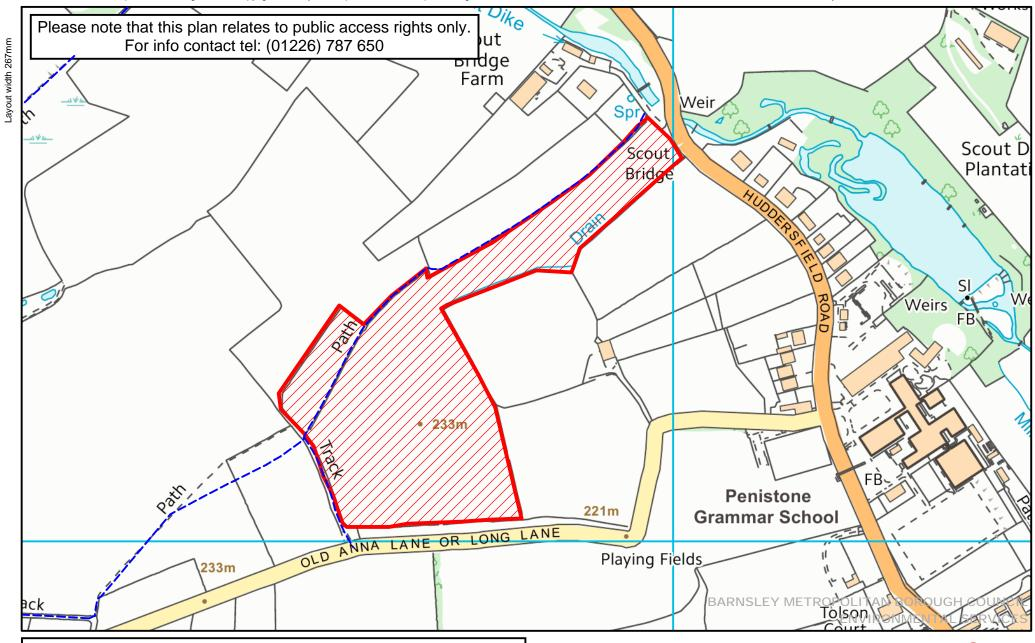
Section 31(6) [Highways Act 1980] plan: land at Cliff Road, Darfield

%



Section 31(6) [Highways Act 1980] plan: land south of West Street, Hoyland





Section 31(6) [Highways Act 1980] plan: land at Old Anna Lane, Penistone



Layout width 267mm

Section 31(6) [Highways Act 1980] plan: land at Penistone Showground

%

Layout width 267mm

Section 31(6) [Highways Act 1980] plan: land at Blacker Hill

%

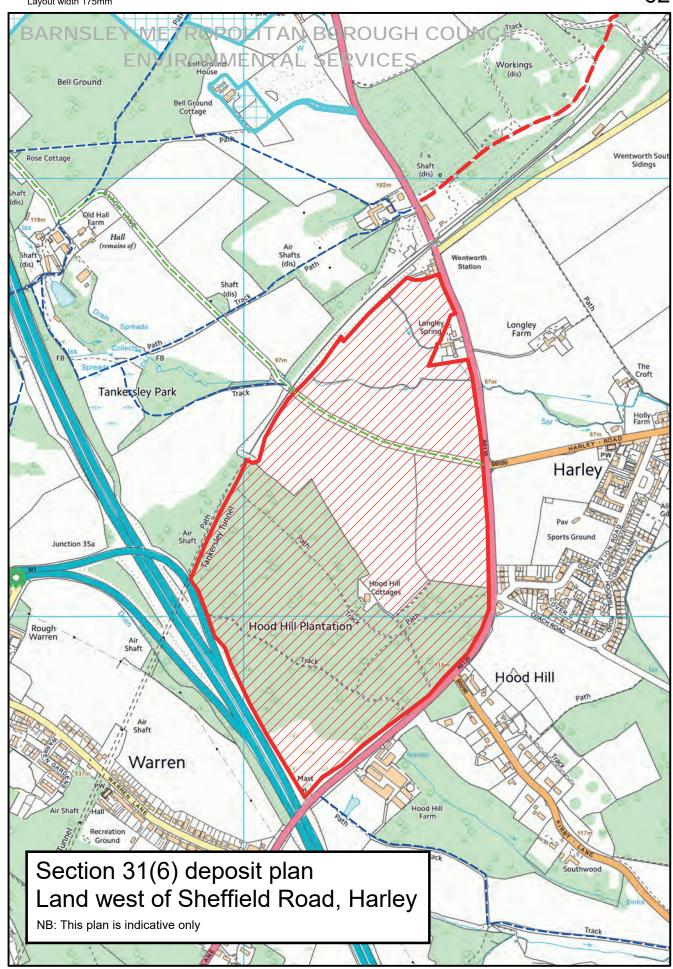
NB: This plan is indicative only

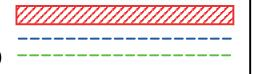
Recreation Ground

Blacker

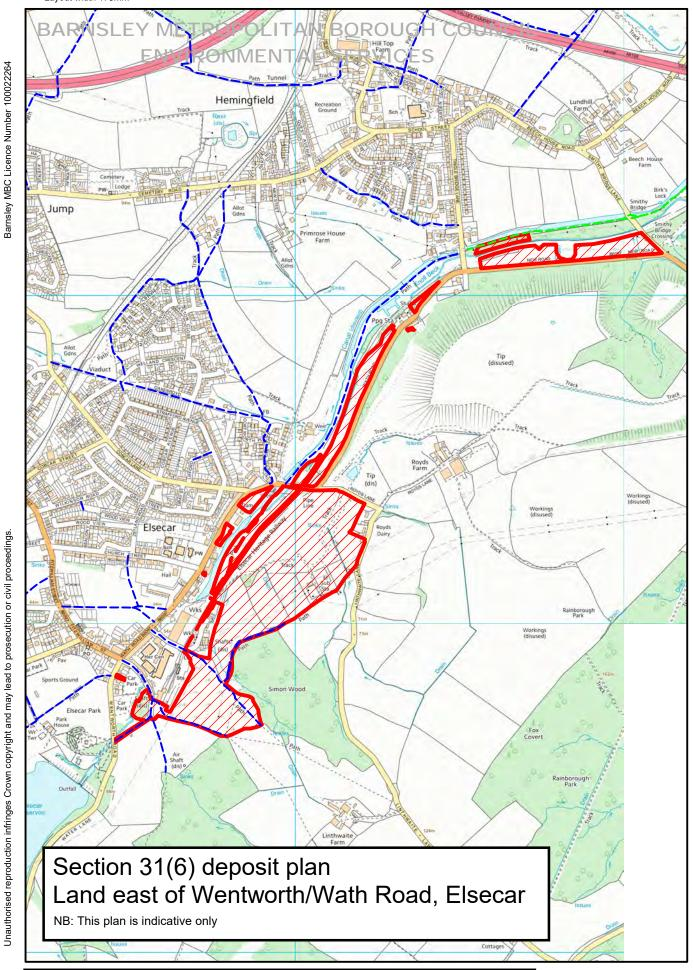
Hill

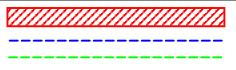
Barnsley MBC Licence Number 100022264



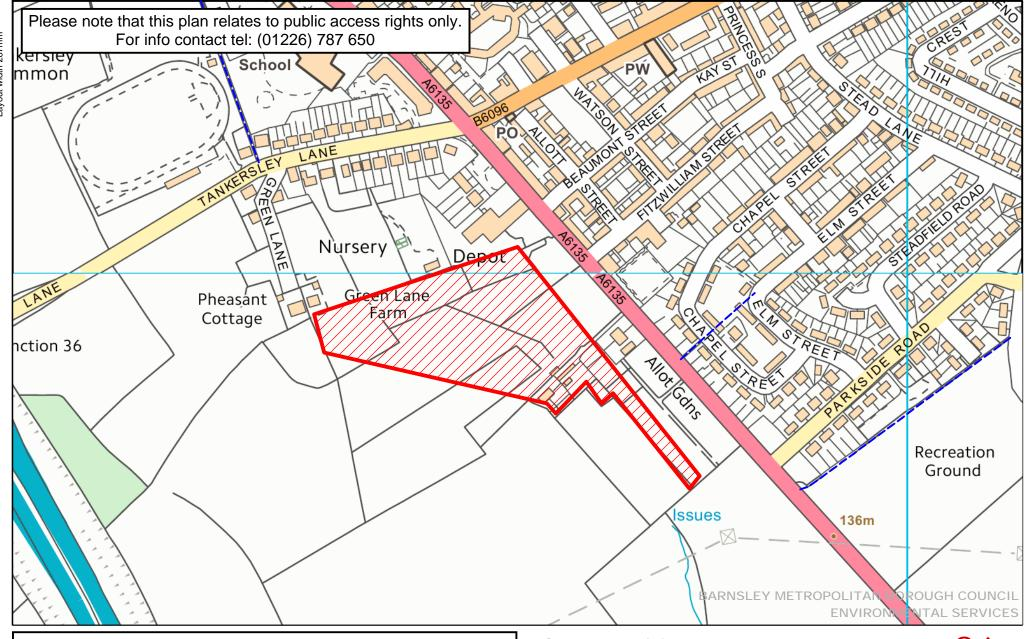






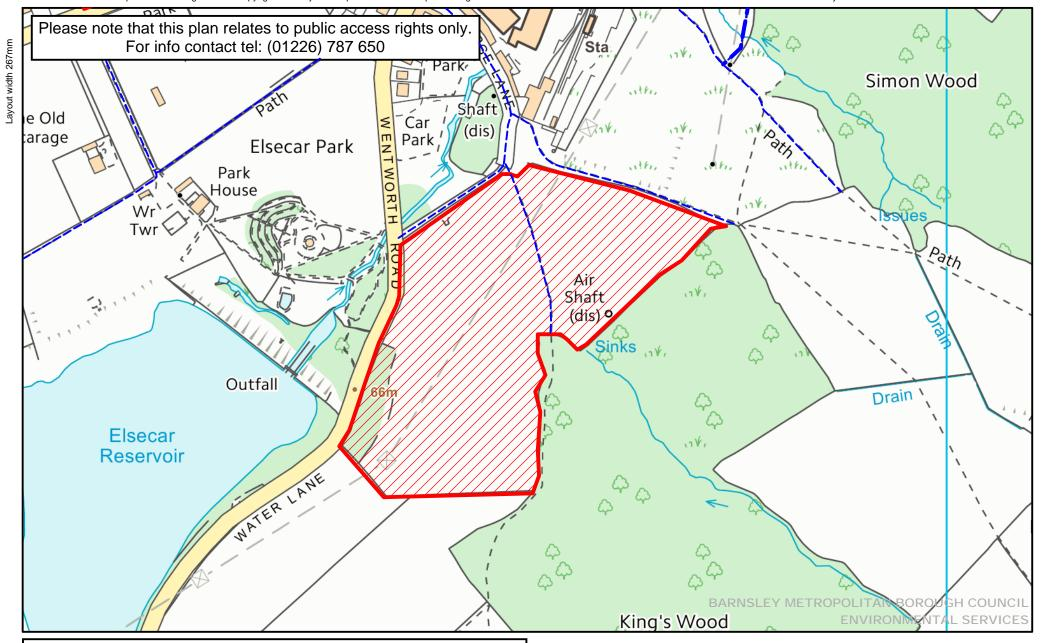






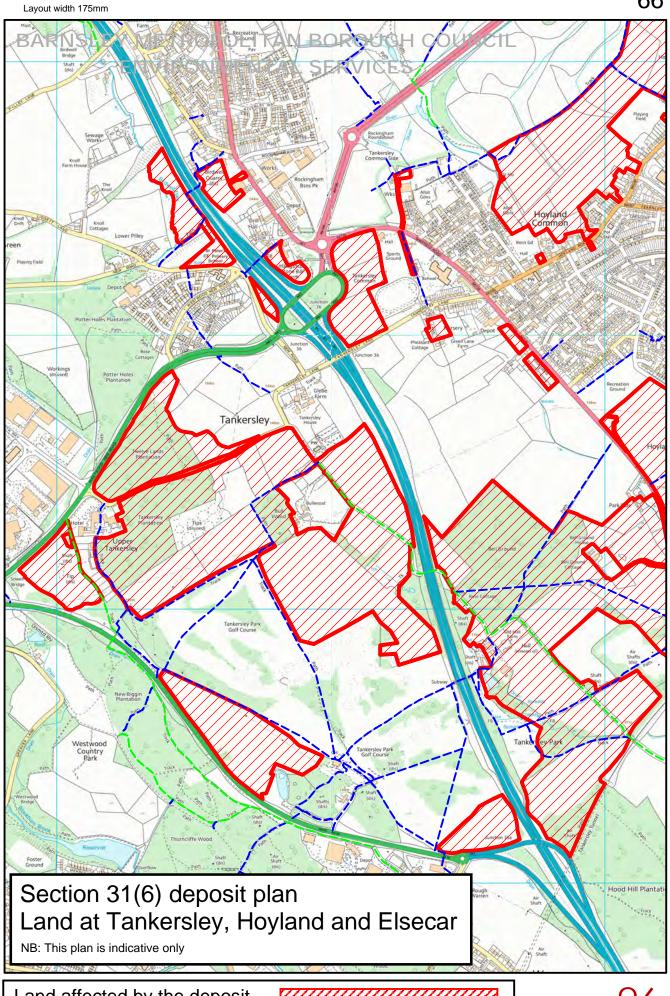
Section 31(6) [Highways Act 1980] plan: land west of Sheffield Road, Tankersley

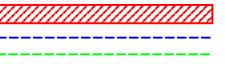




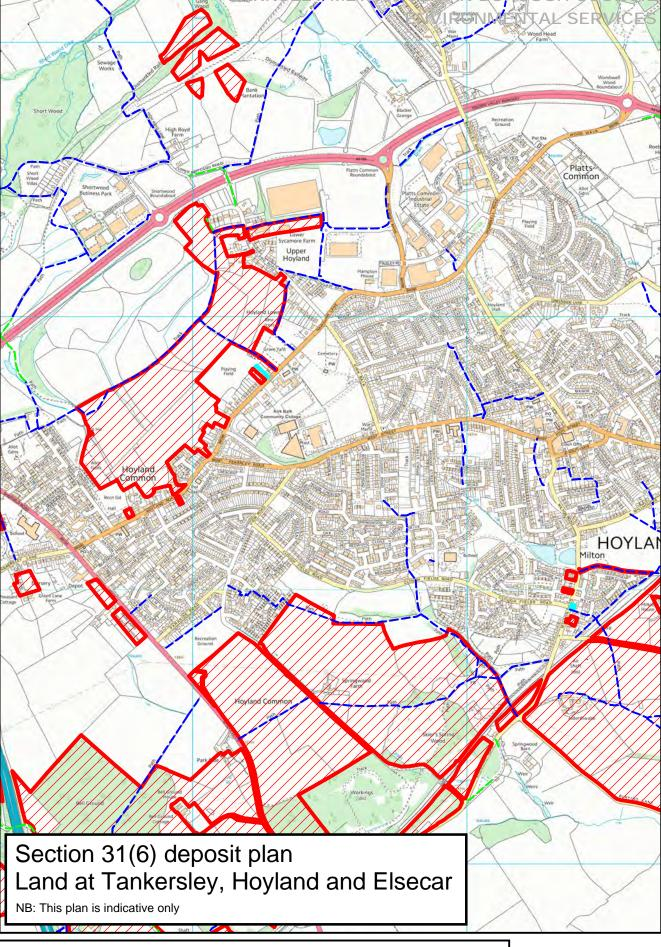
Section 31(6) [Highways Act 1980] plan: land east of Wentworth Road, Elsecar





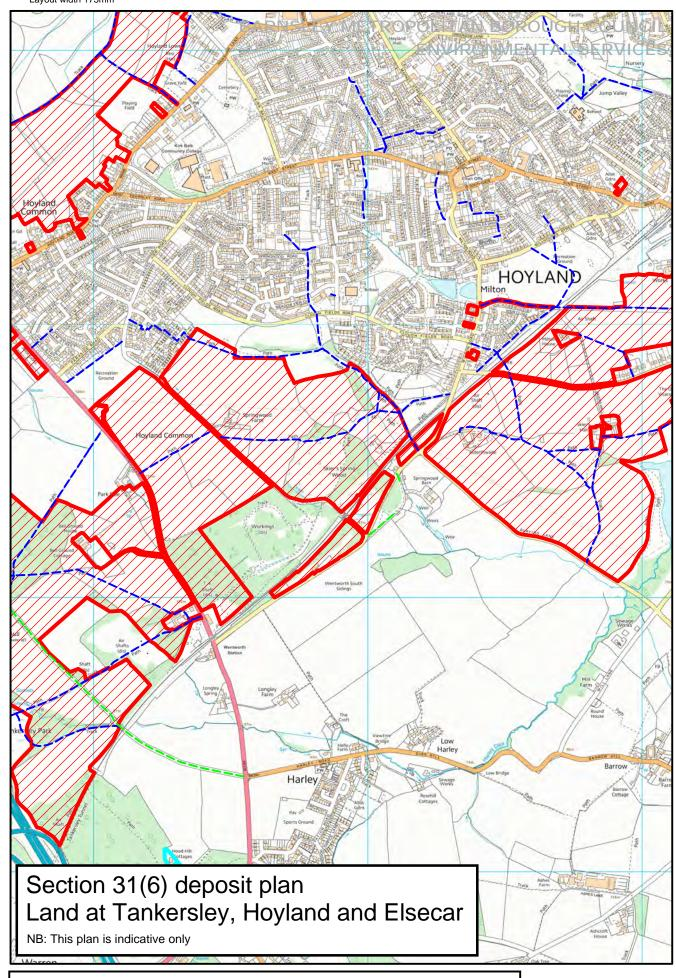


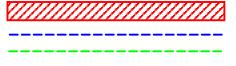


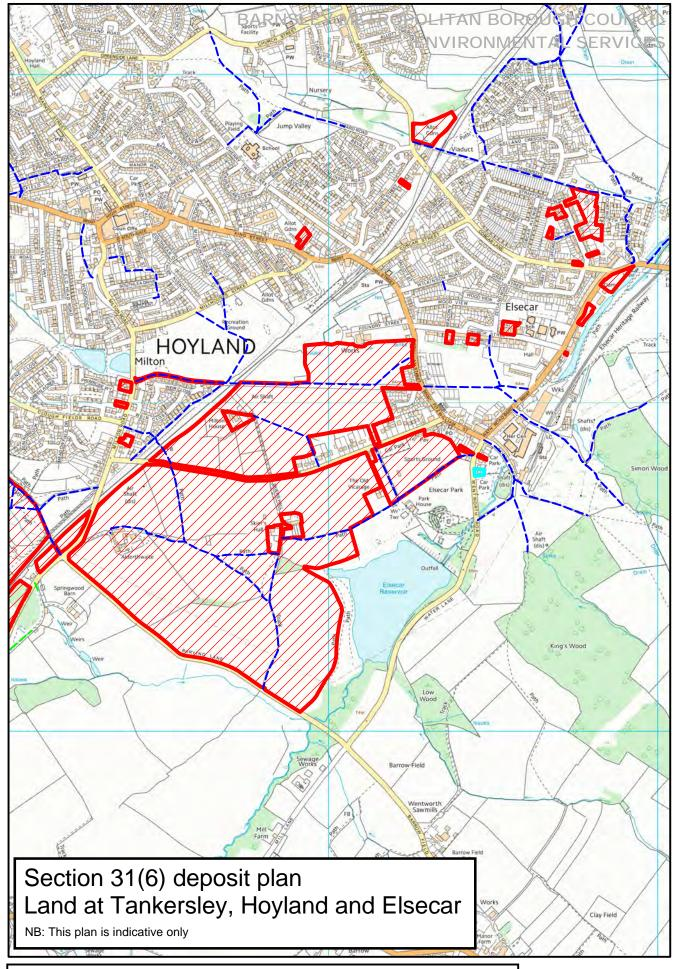


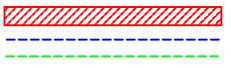


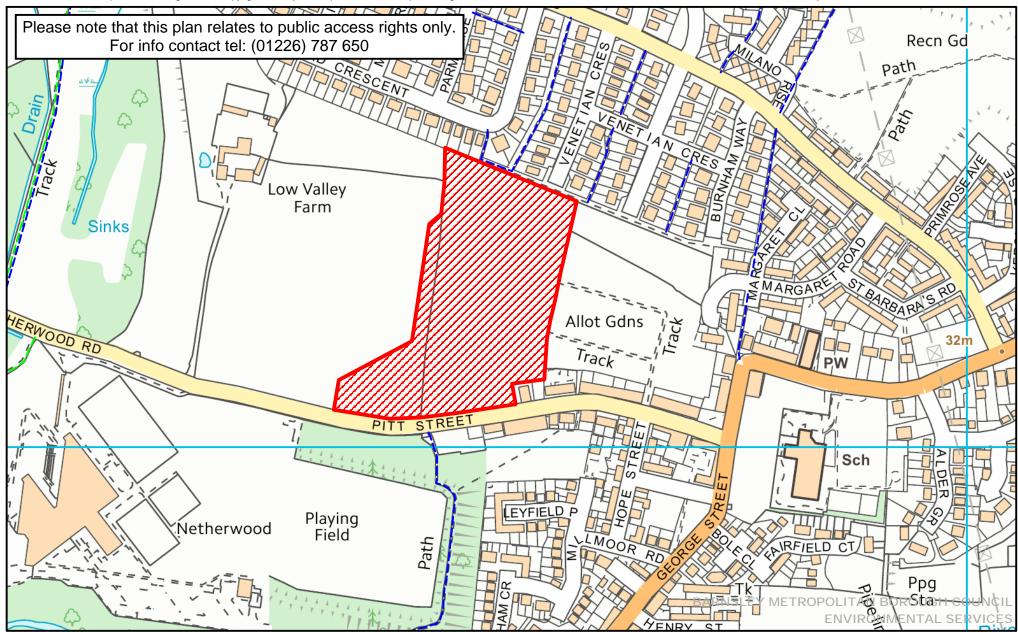
Barnsley MBC Licence Number 100022264







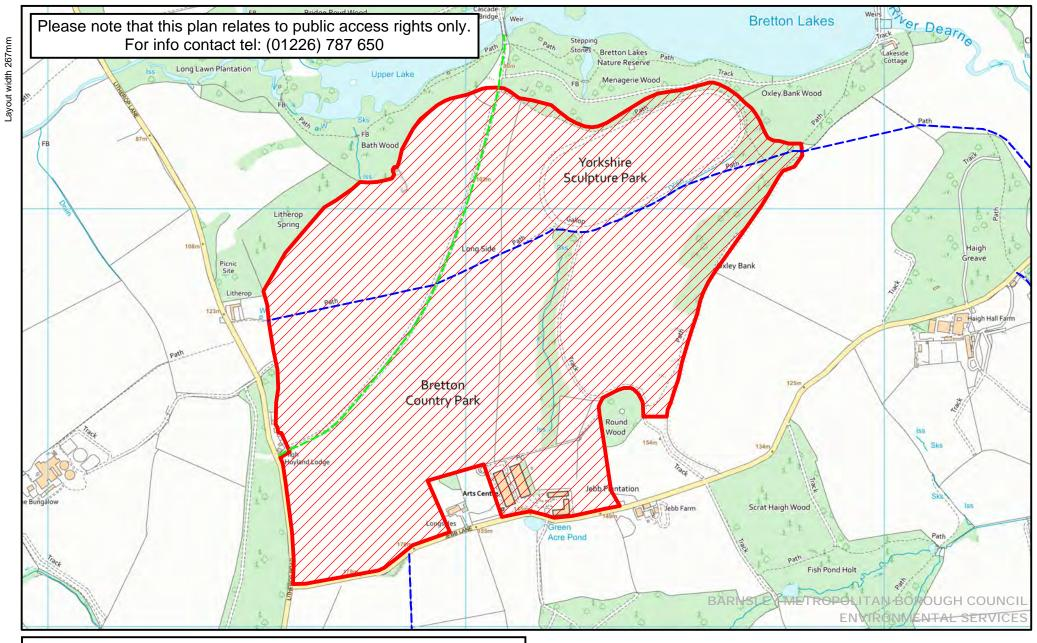




Layout width 267mm

Section 31(6) [Highways Act 1980] plan: land at Pitt Lane, Darfield





Section 31(6) [Highways Act 1980] plan: land at Yorkshire Sculpture Park